Provenance of the detrital garnets and spinels from the Albian sediments of the Czorsztyn Unit (Pieniny Klippen Belt, Western Carpathians, Slovakia)

ROMAN AUBRECHT^{1,4}, ŠTEFAN MÉRES², MILAN SÝKORA¹ and TOMÁŠ MIKUŠ³

¹Department of Geology and Paleontology, Faculty of Natural Sciences, Comenius University, Mlynská dolina G, 842 15 Bratislava, Slovak Republic; aubrecht@fns.uniba.sk; sykora@fns.uniba.sk

²Department of Geochemistry, Faculty of Natural Sciences, Comenius University, Mlynská dolina G, 842 15 Bratislava, Slovak Republic; meres@fns.uniba.sk

³Geological Institute, Slovak Academy of Sciences, Severná 5, 974 01 Banská Bystrica, Slovak Republic; mikus@savbb.sk
⁴Geophysical Institute, Slovak Academy of Sciences, Dúbravská cesta 9, 845 28 Bratislava, Slovak Republic

(Manuscript received August 14, 2008; accepted in revised form June 25, 2009)

Abstract: According to earlier concepts, the Czorsztyn Unit (Oravic Superunit, Pieniny Klippen Belt, Western Carpathians) sedimented on the isolated Czorsztyn Swell which existed in the Middle Jurassic-Late Cretaceous time in the realm of the Outer Western Carpathians. This paper brings new data providing an alternative interpretation of its Cretaceous evolution. They are based on heavy mineral analysis of the Upper Aptian/Lower Albian sediments of the Czorsztyn Unit. They rest upon a karstified surface after a Hauterivian-Aptian emersion and are represented by condensed, red marly organodetritic limestones with some terrigenous admixture (Chmielowa Formation). The heavy mineral spectrum is dominated by spinels, followed by garnet, with lesser amounts of zircon, rutile and tourmaline. The composition of the majority of the detrital garnets shows that they were derived from primary HP/UHP parental rocks which were recrystallized under granulite and amphibolite facies conditions. The garnets were most probably derived directly from the magmatic and metamorphic rocks of the Oravic basement, as the high-pyrope garnets are known to be abundant in Mesozoic sediments all over the Outer Western Carpathians. The presence of spinels is surprising. According to their chemistry, they were mostly derived from mid-oceanic ridge basalts (MORB) peridotites, supra-subduction zone peridotites (harzburgites) and transitional lherzolite/ harzburgite types. Only a lesser amount of spinels was derived from volcanics of BABB composition (back-arc basin basalts). The presence of this ophiolitic detritus in the Czorsztyn Unit is difficult to explain. Ophiolitic detritus appeared in the Aptian/Albian time only in the units which were considered to be more distant, because they were situated at the boundary between the Central and the Outer Western Carpathians (Klape Unit, Tatric and Fatric domains). The hypothetical Exotic Ridge which represented an accretionary wedge in front of the overriding Western Carpathian internides was considered to be a source of the clastics. In previous paleogeographical reconstructions, the Czorsztyn Unit was situated north of the Pieniny Trough (considered to be one of the branches of the Penninic-Vahic Ocean). In the trough itself, the ophiolitic detritus appeared as late as in the Senonian and there was no way it could reach the Czorsztyn Swell which was considered to be an isolated elevation. The new results presented herein show that these reconstructions do not fit the obtained data and infer a possibility that the Czorsztyn sedimentary area was not isolated in the Cretaceous time and it was situated closer to the Central Carpathian units than previously thought. A new paleogeographical model of the evolution of the Pieniny Klippen Belt is presented in the paper: Oravic segment was derived from the Moldanubian Zone of the Bohemian Massif by the Middle Jurassic rifting which caused block tilting where most of the Oravic units were arranged north of the Czorsztyn Swell. The Oravic segment was situated in the lateral continuation of the Central and Inner Western Carpathians from which it was detached by later clockwise rotation. The Oravic segment was then laterally shifted in front of the Central Western Carpathians, together with remnants of the Meliatic suture zone which represented a source for the exotics to the Klape, Tatric, Fatric and Oravic units.

Key words: Cretaceous paleogeography, provenance, Pieniny Klippen Belt, heavy minerals.

Introduction

The Pieniny Klippen Belt (Fig. 1) is a narrow, tectonically complicated zone of the Western Carpathians, forming the boundary between their internides and externides. The zone represents a melange of various paleogeographic-tectonic units coming from the Central Western Carpathians and from the independent Oravic Superunit which dominates the Pieniny Klippen Belt. The shallowest Oravic unit is the Czorsztyn Unit which is considered to be paleogeographically located on a swell or ridge (Fig. 2). Its sedimentary record is known from

the Hettangian till the latest Cretaceous. Shallow-marine deposits dominated the Bajocian to Valanginian lithostratigraphy of this unit (Fig. 3). After the Valanginian, a hiatus encompassing the whole Hauterivian, Barremian and substantial parts of the Aptian occurred in this unit (Aubrecht et al. 2006). Tithonian to Valanginian formations of this unit are often covered by pelagic Albian to Cenomanian red marly limestones, marlstones and radiolarites (Chmielowa and Pomiedznik Formations). The cause and character of this hiatus were for a long time unclear. Submarine non-deposition and erosion were the most preferred explanations because of

doi: 10.2478/v10096-009-0034-z

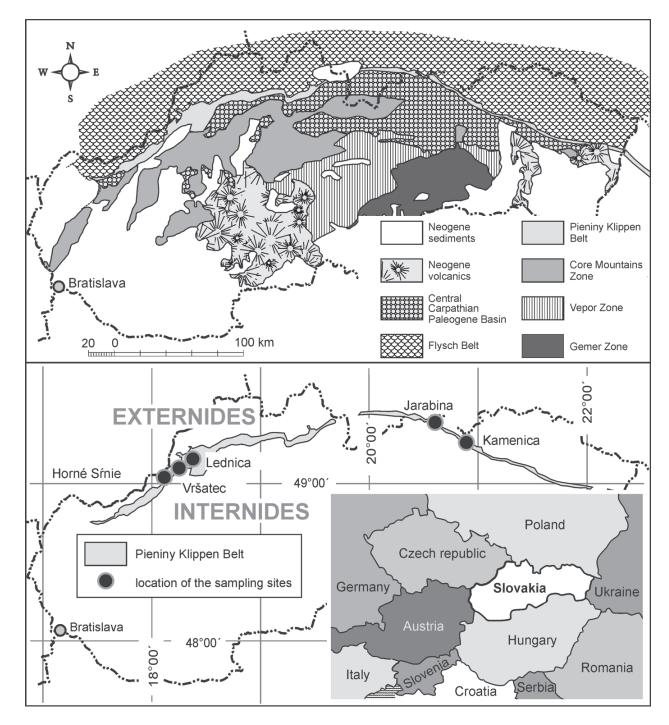


Fig. 1. Structural scheme of Slovakia (according to Lexa et al. 2000 — modified) and location of the sampling sites.

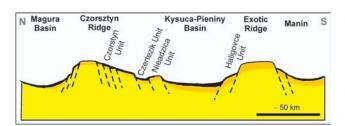


Fig. 2. Reconstruction of the paleogeographical position of the individual Oravic units after Birkenmajer (1977, slightly modified).

the pelagic character of the overlying sediments. Detailed studies, however, showed that the hiatus resulted from emersion, erosion and karstification of the older sediments (Aubrecht et al. 2006). The research also revealed that the deposition of the overlying Chmielowa Formation started in the Late Aptian in the form of red organodetritic limestones with phosphatic stromatolites and oncoids and sandy detrital admixtures which are locally preserved at the base of the formation. Already the thin-section study revealed the presence of spinel grains, together with some small basaltic pebbles in

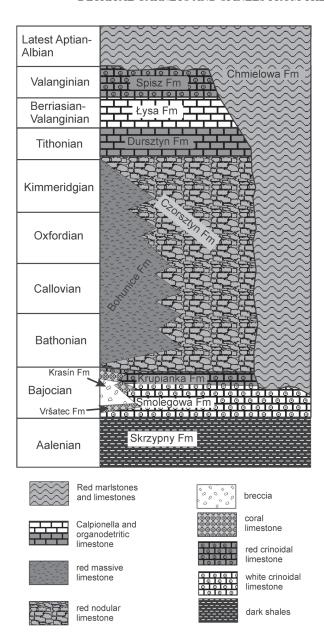


Fig. 3. Lithostratigraphic chart of the Czorsztyn Unit from Aalenian to Albian.

these limestones, and provoked detailed heavy mineral analysis which brought unexpected results with far-reaching consequences in the paleogeography of the Outer Carpathians.

Studied localities and analytical methods

Seven samples from six localities were analysed for heavy minerals: Vršatec I, Vršatec II, Horné Sŕnie (2 samples), Lednica, Jarabina and Kamenica (Fig. 1; for the detailed location of the sampling sites see Aubrecht et al. 2006). The average weight of the samples was about 2 kg. To separate the sandy siliciclastic admixture, the samples were dissolved in acetic acid and washed by water. The fraction between 0.08 and

0.71 mm was separated by sieving. Smaller grains were washed out because of the difficulty of determining by optical methods. The remaining fraction underwent separation in heavy liquids (bromoform and tetrabromethane, densities 2.8 and 2.92 respectively). The fraction 0.08-0.25 mm was studied in transmitting light, the whole fraction was also examined by a stereomicroscope. The percentages of the heavy mineral assemblages were determined by ribbon point counting. Spinels and garnets were hand-picked, then mounted in epoxy resin, polished and coated with carbon.

The spinels were analysed using a wave-dispersion (WDS) electron microprobe at the Department of Mineralogy in the Natural History Museum, London (UK). The microprobe used was Cameca SX50. The following operating conditions were used: 20 kV accelerating voltage, 20 nA beam current, beam diameter 2-5 µm, counting time 20 seconds, ZAF corrections, standards (*n-natural*, sy-synthetic) — TiO₂ (sy), CaTiO₃ (sy), V (sy), wollastonite (n), Cr₂O₃ (sy), Mn (sy), hematite (sy), Co (sy), Ni (sy), ZnS (sy), Al₂O₃ (sy), diopside (n), MgO₂ (sy). Fe²⁺ and Fe³⁺ in spinels were calculated assuming an ideal stoichiometry. The composition of garnets was determined using a CAMECA SX-100 electron microprobe at the State Geological Institute of Dionýz Štúr in Bratislava. The analytical conditions were 15 kV accelerating voltage and 20 nA beam current, with a peak counting time of 20 seconds and a beam diameter of 2-10 µm. Raw counts were corrected using a PAP routine.

Results and source rocks interpretation

Percentages of heavy minerals

In all the samples, spinels and garnets are dominant, with lesser amounts of rutile, tourmaline and zircon (Fig. 4). In some samples, increased numbers of tourmaline, anatase and magnetite were recorded (Fig. 4, Table 1). Kyanite and ilmenite grains were also found in rare cases. For provenance studies of this assemblage, chemical analyses of the two most abundant minerals, garnet and spinel, were carried out.

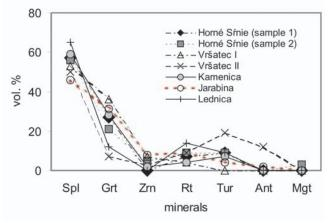


Fig. 4. Diagram showing percentages of the individual heavy minerals in the examined samples.

Table 1: Percentual ratios of heavy minerals in the examined samples.

Locality	Spl	Grt	Zrn	Rt	Tur	Ant	Mgt
Horné Sŕnie 1	57	27	0	7	9	0	0
Horné Sŕnie 2	56	21	5	9	9	0	3
Vršatec 1	53	36	7	4	0	0	0
Vršatec 2	50	7	3	9	19	12	0
Lednica	65	12	0	14	9	0	0
Kamenica	59	28	2	4	7	0	0
Jarabina	46	31	8	9	4	2	0

Explanations: **Spl** — spinels, **Grt** — garnet, **Zrn** — zircon, **Rt** — rutile, **Tur** — tourmaline, **Ant** — anatase, **Mgt** — magnetite. All symbols for rock-forming minerals in this paper were used according to Kretz (1983).

Chemical composition of detrital garnets and their origin

Garnets belong to a group of rock-forming minerals with high importance for interpretations of the genesis of many types of rocks: (1) garnets are useful in defining metamorphic conditions, (2) can be utilized for the estimation of the p-T history of the host rock, (3) garnets are very good indicators of their parental rock types (mafic, felsic, Mn-rich, V-rich, Cr-rich, etc.), (4) detrital garnets are useful in paleogeography. Natural garnets grown in various metamorphic conditions were classified by Méres (2008; Figs. 5 and 6) in pyrope-almandine-grossular and pyrope-almandine-spessartine triangle diagrams. Three main groups were distinguished: (A) garnets from HP/UHP (high-pressure to ultra-high-pressure conditions), (B) garnets from eclogite and granulite facies conditions, with C1 — transitional subgroup between the granulite and amphibolite facies conditions and C2 — subgroup of the amphibolite facies conditions. These groups have been distinguished according to their chemical compositions and inclusions.

The garnets from HP/UHP conditions displaying typical composition Prp_{<70}Alm_{~15}Grs_{~10}Sps_{<1}Uvar_{<5}, are homogeneous (only the B group and C1 subgroup have diffusion zoning) and contain typical inclusions of the minerals from the

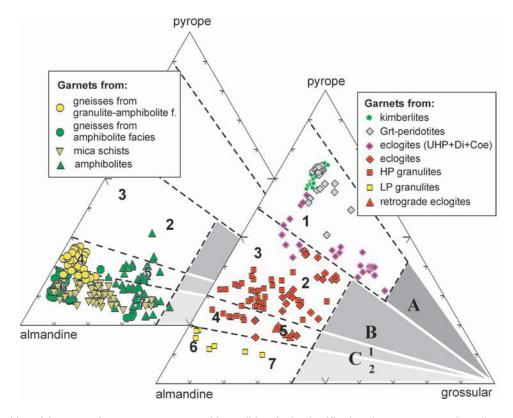


Fig. 5. Composition of the garnets from UHP/HP metamorphic conditions in the classification diagrams "pyrope-almandine-grossular" (Méres 2008). Explanations: **A** = field of Grt compositions from HP/UHP conditions; **B** = field of Grt compositions from granulite and eclogite facies conditions; **C1** = transitional field of Grt compositions from high amphibolite to granulite facies conditions; **C2** = field of Grt compositions from amphibolite facies conditions (Comment: field C2 includes many other Grts too: Grt from blue schists, Grt from skarns, Grt from serpentinites, Grt from igneous rocks, etc.). No. 1–7: Source rocks of the individual garnets (see text).

Source of the garnet compositions. Right diagram: Grt from HP granulites in the Góry Sowie Mts (Polish Sudetes; O'Brien et al. 1997), Grt from peridotites, eclogites and granulites from the Bohemian Massif (Messiga & Bettini 1990; Nakamura et al. 2004; Seifert & Vrána 2005; Vrána et al. 2005; Medaris et al. 2006a,b; Janoušek et al. 2006, 2007; Racek et al. 2008), Grt from HP and UHP eclogites and garnet peridotites from the Western Gneiss Region (WGR, Norway; Krogh Ravna & Terry 2004), Grt from kimberlites (Schulze 1997), Grt from eclogites with inclusions of diamond (Schulze 1997), Grt from HP granulites, from UHP eclogites with inclusions of coesite and Grt peridotites from the Saxonian Erzgebirge and Granulitgebirge (Massonne & Bautsch 2004). Left diagram: Grt from mica schists, gneisses and amphibolites and amphibolized eclogites occurrence in the pre-Alpine basement rocks of the Western Carpathians Mts (Hovorka et al. 1987; Méres & Hovorka 1989, 1991; Hovorka & Méres 1990, 1991; Korikovsky et al. 1990; Hovorka et al. 1992; Janák et al. 1996, 2001, 2007; Hovorka & Spišiak 1997; Vozárová & Faryad 1997; Faryad & Vozárová 1997; Janák & Lupták 1997; Méres et al. 2000; Faryad et al. 2005).

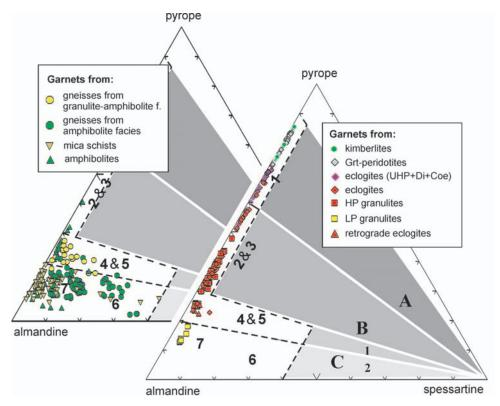


Fig. 6. Composition of the garnets from granulite and amphibolite facies conditions in the classification diagrams "pyrope-almandine-spessartine" (Méres 2008). Explanations as Fig. 5.

UHP conditions such as phengite, kyanite, coesite or diamond. The garnets from eclogite facies conditions have most commonly $Prp_{30-50}Alm_{35-45}Grs_{\sim 10}Sps_{<1}$ composition and contain inclusions of the minerals like omphacite, phengite, rutile, kyanite, zoisite and Al-Cr-spinels. The garnets from granulite facies conditions are characterized by Prp₂₀₋₃₀Alm₅₀₋₆₀ Grs_{<30}Sps_{<2} composition and contain inclusions of minerals such as diopside, rutile, spinel, amphibole or pargasite. The garnets from the transitional subgroup between the granulite and amphibolite facies conditions (C1) generally display Prp₁₅₋₂₅Alm_{<70}Grs_{<30}Sps_{<3} composition and contain inclusions of minerals typical for high-grade amphibolite facies rocks (e.g. Cpx+Hbl+Plg symplectites). The garnets from amphibolite facies conditions (C2 subgroup) generally have Prp<15Alm~75Grs<30Sps>3 composition. Prograde growth zonation and inclusions of the minerals like kyanite, sillimanite, andalusite, staurolite, chloritoide, biotite, plagioclase, amphibole, K-feldspar, epidote and muscovite are typical for these garnets. In the C2 subgroup, garnets from many other sources integrate, for example garnets from igneous rocks (granitoids, syenites), HP/LT metamorphic rocks, contact-metamorphosed rocks (skarns) or from serpentinites.

Some garnet grains from the examined samples showed preserved euhedral crystal shape; most of the grains were subangular, showing a low-grade of roundness (Fig. 7a). Some of the analysed garnet grains bear traces of intrastratal etching. Electron microprobe analyses of the detrital garnets (48 grains, 105 analyses) from the Vršatec I, Vršatec II, Jarabina, Horné Sŕnie, Lednica and Kamenica localities show significant variation in chemistry. Variation of garnet composition is

expressed in the relative proportions of the pyrope, almandine, grossular and spessartine end member components (Table 2). The garnets were classified according to the above mentioned pyrope-almandine-grossular and pyrope-almandine-spessartine diagrams (Méres 2008). The composition of detrital garnet grains shows that they can be subdivided into 7 groups, according to their parental rocks (Fig. 8a and Fig. 8b):

- (1) Garnets derived from UHP eclogites or garnet peridotites (Fig. 8a and Fig. 8b field A.1). This garnet assemblage is dominated by high pyrope (around and higher 50 mol %), moderate almandine (30–40 mol %) and grossular (11–17 mol %) and low spessartine components (less than 1 mol %). The garnets are relatively homogeneous due to their high-temperature equilibration above 600–650 °C. The garnets locally contain inclusions of Al_2SiO_5 (kyanite, Fig. 7—Grt 2–9).
- (2) Garnets derived from HP eclogites and HP mafic granulites (Fig. 8a and Fig. 8b field B.2) are also homogeneous. These garnets are characterized by high pyrope (30–50 mol %), moderate almandine (40–50 mol %) and grossular (17–20 mol %) molecule and very low spessartine contents (less than 2 mol %).
- (3) Garnets derived from felsic and intermediate granulites (Fig. 8a and Fig. 8b field B.3). These garnets are dominated by relatively high pyrope (30-40 mol %), moderate almandine (48-60 mol %), higher amounts of grossular molecules (less than 5 mol %) and very low spessartine (less than 2 mol %). These garnets are relatively homogeneous.
- (4) Garnets derived from gneisses metamorphosed under P-T transitional to granulite and amphibolite facies condi-

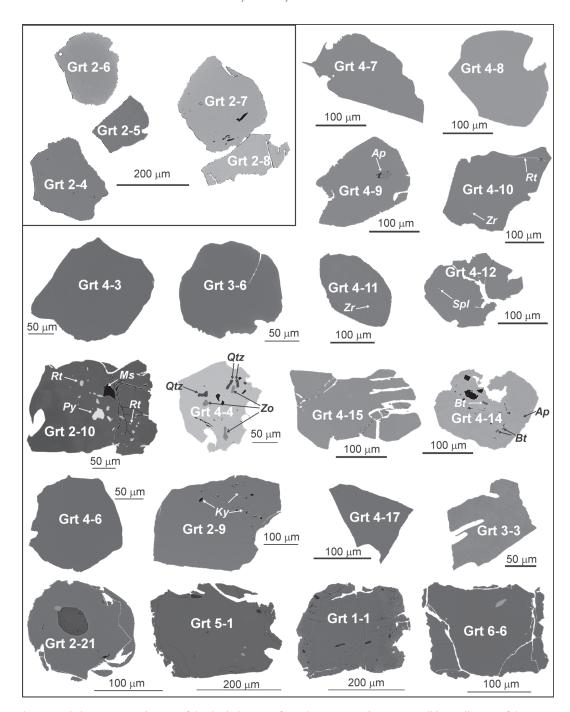


Fig. 7a. Back-scattered electron (BSE) images of the detrital garnets from the Upper Aptian/Lower Albian sediments of the Czorsztyn Unit.

tions (Fig. 8a and Fig. 8b field C1.4&5). They have higher almandine contents (60–70 mol %), lower pyrope contents (20–30 mol %) than the granulitic garnets, but low content of spessartine (<2 mol %) and grossular (<5 mol %). These garnets are homogeneous.

(5) Garnets derived from amphibolites metamorphosed under transitional P-T granulite to amphibolite facies conditions (Fig. 8a and Fig. 8b field C1.4&5). They differ from the 4-group garnets by having higher proportions of the grossular molecule (6-30 mol %) and relatively lower almandine contents (45-60 mol %). These garnets locally contain inclusions

(Fig. 7a) of spinel (Spl in Grt 4-12), TiO₂ (Rtl in Grt 2-10), muscovite (Ms in Grt 2-10) and pyrite (Py in Grt 2-10).

- (6) Garnets derived from gneisses metamorphosed under amphibolite facies conditions (Fig. 8a and Fig. 8b field C2.6). They have the highest almandine contents (>70 mol %), lowest pyrope contents (<20 mol %) and highest contents of spessartine (2-28 mol %) of the studied detrital garnets. Contents of grossular were less than 7 mol %.
- (7) Garnets derived from amphibolites metamorphosed under amphibolite facies conditions (Fig. 8a and Fig. 8b field C2.7). They differ from the group 6 by having higher




Fig. 7b. Back-scattered electron (BSE) images of the detrital spinel, rutile, ilmenite, kyanite and zircon from the Upper Aptian/Lower Albian sediments of the Czorsztyn Unit.

proportions of the grossular molecule (7–45 mol %) and lower almandine contents (45–55 mol %). These garnets (together with the garnets from the group 6) exhibit chemical growth zoning characterized by Ca- and Mn-richer cores and Fe- and Mg-richer rims (Fig. 7a—Grt 4–4; Table 2). Occurrence of the growth zoning in the garnets indicates their origin in the temperature field below 600 °C. The inclusions (Fig. 7a) in the detrital garnets of the 6 and 7 groups are mainly apatite (Ap in Grt 4–9, Grt 4–14), biotite (Bt in Grt 4–14), zoisite (Zo in Grt 4–4), SiO₂ (Qtz in Grt 4–4) and zircon (Zr in Grt 4–10 and in Grt 4–11). Part of the garnets belonging to this group which has higher grossular (27–48 mol %) and spessartine contents

(3-30 mol %) was most likely derived from HP/LT metaultramafites (number 7* in Table 2).

The variable compositions of the analysed detrital garnets suggest, that the source area comprised predominantly large complexes of the metamorphic parental rocks formed under medium to high-grade conditions. Garnets from the rocks like garnet peridotite, eclogite and granulite (Fig. 8a,b field A and field B) indicate that their source area was initially metamorphosed under HP(UHP?)/HT conditions. Garnets from the rocks such as gneisses and amphibolites (Fig. 8a,b field C2) indicate the amphibolite facies metamorphism. The garnet compositions show continuous distribution between the two

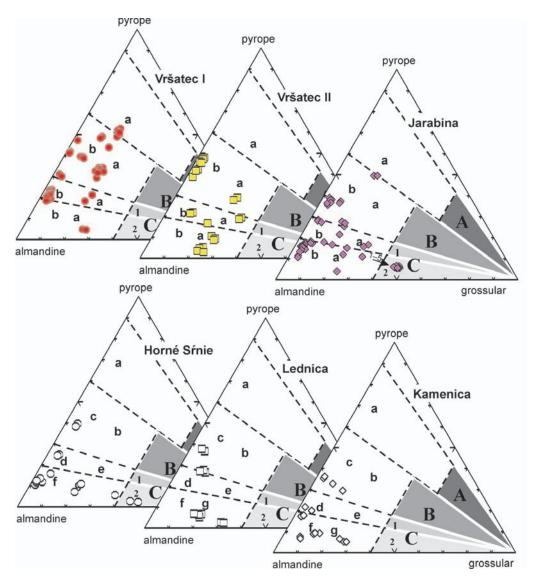


Fig. 8a. Ternary diagrams of the almandine-pyropegrossular ratios, classifying the source rocks of the studied detrital garnets from Upper Aptian/Lower Albian sediments of the Czorsztyn Unit according to their origin. Explanations see Fig. 5 and Fig. 6.

end-members (represented by the fields C1 and C2). It suggests that the initial HP/UHP complex of the parental rocks was exhumed and *retrogressively recrystallized* under granulite and amphibolite facies conditions. Population of the detrital garnets (Fig. 8a,b) from Vršatec I, Vršatec II and Jarabina localities indicates a relatively high proportion of garnets derived from HP/UHP parental rocks, and suggests erosion of the lower part of the metamorphic rock complex. Relatively high amount of garnets from amphibolite facies conditions found at Horné Sŕnie, Lednica and partly Jarabina localities suggests a rock source from the upper parts of the metamorphic rock complexes.

Chemical composition of spinels and their origin

The spinel grains were mostly fragmented (Fig. 7b); their roundness is low (the grains are mostly subangular). The analysed spinels (Table 3) show some chemical variability, mainly in the most important parameters, such as Mg# (Mg/Mg+Fe²⁺), Cr# (Cr/Cr+Al), TiO₂ and Fe²⁺/Fe³⁺. This variability points to different sources of spinels. To distinguish the

spinels derived from peridotites and volcanics, a diagram of ${\rm TiO_2}$ vs. ${\rm Al_2O_3}$ is used (Fig. 9; Lenaz et al. 2000; Kamenetsky et al. 2001). To estimate diversity of the original tectonic position of ophiolites, classification of peridotites on the basis of spinel chemistry is used (Fig. 10; Dick & Bullen 1984). On the basis of the spinel chemistry, three main groups can be distinguished: mantle peridotite spinels, volcanic spinels and rare altered spinels.

Peridotite spinels have variable composition resulting from Al₂O₃ contents, which enables us to distinguish two different groups. The first group is characterized by increased Al₂O₃ contents (40-56.99 mol %) and MgO contents (18.54-19.48 wt. %). Their Cr# ranges from 10 to 30 mol % and Mg# from 66 to 78 mol %. This composition is typical for MORB (mid-oceanic ridge basalts) peridotites. According to Dick & Bullen's (1984) classification, these spinels correspond to the I-type peridotites (lherzolites). The second group is composed of spinels with lower Al₂O₃ contents (12.82-26.09 wt. %) and also lower MgO contents (9.29-14.02 wt. %). Their Cr# is higher (51-74 mol %) and Mg# lower (47-69 mol %) than in the first group. Such spinels correspond to SSZ peridotites

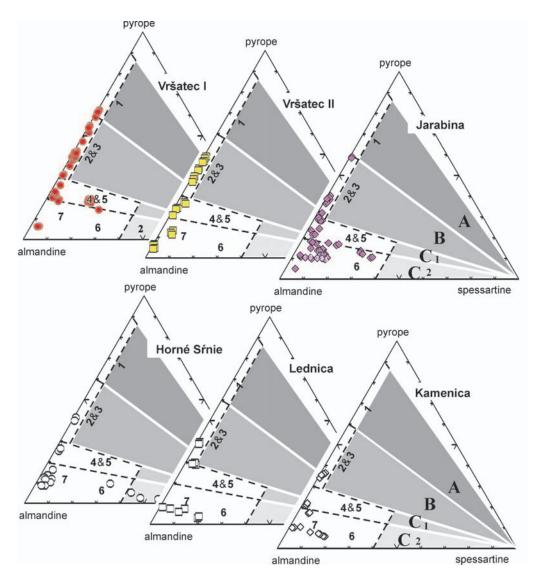


Fig. 8b. Ternary diagrams of the almandine-pyropespessartine ratios, classifying the source rocks of the studied detrital garnets from the Upper Aptian/ Lower Albian sediments of the Czorsztyn Unit according to their origin. Explanations see Fig. 5 and Fig. 6.

(supra-subduction zone) and after Dick & Bullen (1984) they fall within the ranges of II-type and III-type ophiolites (harzburgites).

Spinels of volcanic origin were found rarely (only 10.6 % of the analysed grains). They were found only at Kamenica and Vršatec localities. The $\rm TiO_2$ contents range from 0.22 to 0.44 wt. %. The $\rm Al_2O_3$ contents are more variable (15.39–29.06 wt. %), as are $\rm Cr\#$ (46–70 mol %) in comparison with Mg# (55–64 mol %). The volcanic spinels chemically correspond to the back-arc basin basalts (BABB).

Altered spinels were found only at the Kamenica and Vršatec localities. Their characteristic properties are high Cr_2O_3 contents (51-63 wt. %) and FeO contents (20-24 wt. %). The Fe_2O_3 contents are also increased, whereas the MgO contents have a relatively narrow range (3.56-7.95 wt. %).

Chemical composition of the peridotitic detrital spinels of the Czorsztyn Unit can be compared with Cr-spinels from Mesozoic ultramafic bodies of the Meliata Unit (localities: Dobšiná, Jaklovce, Hodkovce, Sedlice etc.; Mikuš & Spišiak 2007). The first group with higher Al₂O₃ and MgO contents, corresponding to MORB peridotites (lherzolites), has the

same composition as the spinels from the Meliata Unit (Fig. 9). The second group with lower Al_2O_3 and MgO contents has different composition than the spinels from the Meliata Unit (their composition shows lower Al_2O_3 content, Fig. 9). Some spinels from the Vršatec I and Horné Sŕnie localities have similar composition to the spinels from the Penninic units in the Tauern Window in the Eastern Alps (Mikuš & Spišiak 2007).

The studied spinels can also be compared with the spinels from recent adjacent tectonic areas of the Klape and Manín Units (Fig. 11). Majority of them are plotted within Klape and Manín compositional fields except for the Lednica locality, which has the same composition as the spinels from the Meliata Unit.

Paleogeographical interpretation and discussion

On the basis of previous knowledge about the heavy mineral assemblages in the Jurassic and Cretaceous sediments of the Pieniny Klippen Belt, the examined heavy mineral associa-

Table 2: Representative microprobe analyses of detrital garnets from the Czorstyn Unit. Continued on next pages.

Locality					Vršatec I							Vrš	Vršatec II		
Grt No.	2-2	2-5	2-6	2-7	2-8	5-9	5-9	2-10	2-10	8-8	3-6	9-8	3-6	3-8	3-8
Position	core	rim	core	rim	core	core	rim	rim	core	rim	core	nim	rim	rim	core
Grt type	2	2	3	7	1	1	1	5	5	7	3	3	3	ક	ક
SiO_2	40.23	39.76	39.26	37.67	40.90	40.45	40.94	38.62	38.41	37.70	40.07	39.47	39.75	39.10	39.00
TiO_2	0.01	0.02	0.01	0.14	0.03	0.08	0.03	0.03	0.02	0.12	0.00	0.01	0.00	0.07	80.0
Al_2O_3	21.97	22.34	22.16	21.26	22.91	21.27	22.24	21.84	21.69	20.86	21.58	21.75	21.42	21.89	21.44
Cr_2O_3	0.01	0.00	0.00	0.02	0.07	0.08	0.07	0.00	0.00	90.0	0.04	0.05	0.02	0.02	90.0
Fe ₂ O _{3cale}	1.21	0.22	0.00	0.01	0.27	2.50	1.37	0.02	0.00	0.76	1.65	0.84	1.62	0.31	0.82
FeO _{calc}	22.39	23.95	25.82	29.89	19.13	13.72	14.08	25.64	27.50	31.97	23.77	27.08	25.59	22.52	22.15
MnO	0.33	0.51	0.51	1.04	0.32	0.30	0.34	0.99	1.06	0.40	0.50	0.46	0.54	1.08	0.97
$M_{\rm gO}$	9.32	10.77	11.13	1.25	13.50	14.58	14.66	5.55	4.76	0.91	12.46	10.34	11.33	4.83	4.95
CaO	6.85	3.06	0.61	9.37	4.23	6.58	6.57	7.54	6.94	8.73	1.11	0.97	0.94	11.39	11.51
V_2O_3	0.01	0.00	0.01	0.01	0.00	0.00	0.00	0.01	0.00	0.00	0.01	0.00	0.01	0.00	0.00
Total	102.33	100.63	99.51	100.64	101.37	99.55	100.29	100.23	100.37	101.51	101.20	100.96	101.22	101.20	100.97
						Formula 1	normalizatio	n to 12 oxyg	normalization to 12 oxygens and 8 cations	ions					
Si	3.000	2.999	3.001	2.995	2.999	2.995	2.999	2.999	3.000	2.993	3.000	3.000	3.000	2.998	2.999
Ţ	0.001	0.001	0.001	0.008	0.002	0.004	0.001	0.001	0.001	0.007	0.000	0.001	0.000	0.004	0.004
Al	1.931	1.986	1.996	1.992	1.980	1.856	1.920	1.998	1.997	1.952	1.904	1.948	1.906	1.978	1.943
$C_{\mathbf{r}}$	0.000	0.000	0.000	0.001	0.004	0.005	0.004	0.000	0.000	0.004	0.002	0.003	0.001	0.001	0.003
Fe^{3+}	0.068	0.013	0.000	0.001	0.015	0.140	0.075	0.001	0.000	0.045	0.093	0.048	0.092	0.018	0.047
Fe^{2+}	1.396	1.510	1.651	1.987	1.173	0.850	0.862	1.665	1.797	2.123	1.488	1.721	1.616	1.444	1.424
Mn	0.021	0.033	0.033	0.070	0.020	0.019	0.021	0.065	0.070	0.027	0.032	0.029	0.034	0.070	0.063
Mg	1.036	1.211	1.269	0.148	1.476	1.609	1.601	0.642	0.554	0.108	1.391	1.171	1.275	0.552	0.567
Ca	0.547	0.247	0.050	0.798	0.332	0.522	0.516	0.628	0.581	0.742	0.089	0.079	0.076	0.936	0.949
tot. cat.	8.000	8.000	8.000	8.000	8.000	8.000	8.000	8.000	8.000	8.000	8.000	8.000	8.000	8.000	8.000
tot. oxy.	12.000	12.000	12.000	12.000	12.000	12.000	12.000	12.000	12.000	12.000	12.000	12.000	12.000	12.000	12.000
							pu	members (mol %)	ol %)						
almandine	46.54	50.34	54.99	66.17	39.10	28.34	28.74	55.51	59.86	70.76	49.61	57.36	53.85	48.11	47.43
pyrope	34.53	40.34	42.26	4.92	49.18	53.65	53.37	21.41	18.46	3.60	46.36	39.04	42.48	18.39	18.88
grossular	17.61	8.17	1.65	26.45	10.95	16.10	16.50	20.89	19.33	24.06	2.82	2.55	2.41	30.81	30.71
spessartine	0.70	1.09	1.09	2.32	99.0	0.62	0.69	2.17	2.33	06.0	1.06	86.0	1.15	2.33	2.11
uvarovite	0.00	0.00	0.00	0.02	0.02	0.04	0.03	0.00	0.00	0.04	0.00	0.00	0.00	0.01	0.05
andradite	0.62	0.05	0.00	0.01	0.08	1.21	0.65	0.01	0.00	0.56	0.14	90.0	0.12	0.28	0.75
Ca-Ti Gt	0.01	0.01	0.00	0.11	0.01	0.04	0.01	0.02	0.01	0.09	0.00	0.00	0.00	90:0	0.07

Fe₂O_{3calc} and FeO_{calc} calculated from stoichiometry, Grt type = number of the parental rocks in the Fig. 8a,b.

Table 2: Continued.

Locality								Jarabina							
Grt No.	4-3	4-4	4-5	4-6	4-7	4-8	4-9	4-10	4-11	4-11	4-4-1	4-4-2	4-4-3	4-4-4	4-4-5
Position	rim	rim	rim	rim	rim	core	core	core	core	rim		rim	T	• core	
Grt type	3	7*	3	2	9	9	9	9	7	7	7*	7*		7*	7*
SiO_2	38.64	37.99	39.20	38.91	37.58	37.74	37.79	37.43	38.36	38.66	38.71	38.89	38.77	39.22	38.49
TiO_2	0.02	0.11	0.04	0.04	0.00	0.03	0.04	0.05	90.0	90.0	90.0	0.08	0.11	90.0	0.13
Al_2O_3	21.20	21.27	21.69	21.61	21.21	21.49	21.31	21.04	21.68	21.89	21.75	21.71	21.85	22.23	21.73
Cr_2O_3	0.02	0.01	0.05	0.02	0.09	0.00	0.07	0.00	0.01	0.00	0.00	0.00	0.04	0.00	0.00
Fe ₂ O _{3cak}	0.98	0.23	69.0	0.57	0.00	0.00	0.00	0.14	00.0	90.0	0.00	0.14	0.00	0.00	0.00
FeO _{calc}	29.79	19.03	25.49	26.63	33.13	32.52	25.91	36.73	27.56	28.19	20.55	20.59	20.08	20.10	19.29
MnO	1.41	2.23	0.64	0.57	3.94	4.73	12.44	1.59	6.75	4.74	1.41	1.97	2.72	3.33	3.82
MgO	7.03	1.47	10.46	7.27	3.36	3.61	3.03	2.64	3.95	3.92	1.47	1.51	1.48	1.49	1.53
CaO	1.92	16.87	1.66	5.00	1.41	0.95	1.00	1.38	3.41	4.93	16.97	16.62	16.38	16.17	15.63
V_2O_3	0.01	0.00	00.00	0.00	0.00	0.01	00.00	0.00	0.01	0.00	0.01	0.01	0.00	0.00	0.01
Total	101.03	99.20	99.91	100.62	100.71	101.08	101.59	101.01	101.80	102.44	100.93	101.52	101.44	102.61	100.62
						Formula nor	malization to	12 oxygens	and 8 cations						
S	3.000	2.998	2.999	2.999	3.000	2.999	3.000		3.000	2.995	3.003	3.003	2.997	2.998	3.002
Ï	0.001	9000	0.002	0.003	0.000	0.002	0.002	0.003	0.004	0.004	0.003	0.005	0.007	0.004	0.007
Al	1.940	1.978	1.956	1.963	1.996	2.012	1.994	1.987	1.999	1.999	1.988	1.976	1.990	2.002	1.997
Ç	0.001	0.001	0.003	0.001	0.006	0.000	0.004	0.000	0.001	0.000	0.000	0.000	0.002	0.000	0.000
Fe^{3+}	0.057	0.014	0.040	0.033	0.000	0.000	0.000	0.00	0.000	0.003	0.000	0.008	0.000	0.000	0.000
Fe^{2+}	1.934	1.256	1.631	1.717	2.212	2.161	1.720	2.461	1.803	1.826	1.333	1.330	1.298	1.285	1.258
Mn	0.093	0.149	0.042	0.037	0.266	0.318	0.837	0.108	0.447	0.311	0.092	0.129	0.178	0.216	0.252
Mg	0.814	0.173	1.193	0.835	0.400	0.427	0.358	0.315	0.461	0.453	0.169	0.174	0.170	0.170	0.177
Ca	0.160	1.426	0.136	0.413	0.120	0.081	0.085	0.118	0.286	0.409	1.410	1.375	1.357	1.325	1.306
tot. cat.	8.000	8.000	8.000	8.000	8.000	8.000	8.000	8.000	8.000	8.000	8.000	8.000	8.000	8.000	8.000
tot. oxy.	12.000	12.000	12.000	12.000	12.001	12.007	12.002	12.000	12.003	12.000	12.000	12.000	12.000	12.003	12.008
							Grt end mem	nbers (mol %)							
almandine	64.45	41.81	54.33	57.19	73.77	72.34	57.34	81.97	60.16	68.09	44.36	44.21	43.22	42.89	42.03
pyrope	27.13	5.76	39.75	27.82	13.34	14.30	11.94	10.51	15.38	15.11	5.64	5.79	5.67	5.69	5.93
grossular	5.17	46.99	4.43	13.50	4.01	2.70	2.82	3.91	9.52	13.59	46.85	45.43	44.97	44.14	43.45
spessartine	3.10	4.96	1.39	1.24	8.88	10.66	27.89	3.59	14.91	10.36	3.07	4.28	5.94	7.20	8.42
uvarovite	0.00	0.01	0.01	0.01	0.01	0.00	0.01	0.00	0.00	0.00	0.00	0.00	0.05	0.00	0.00
andradite	0.15	0.32	0.09	0.23	0.00	0.00	0.00	0.02	0.00	0.02	0.00	0.18	0.00	0.00	0.00
Ca-Ti Gt	0.00	0.15	00.00	0.02	0.00	0.00	0.00	0.01	0.02	0.03	0.08	0.11	0.15	0.08	0.16

Fe₂O_{scale} and FeO_{cale} calculated from stoichiometry, Grt type = number of the parental rocks in the Figs. 8a,b, 7* — Grt probably from HP/LT metaultramafites.

 Table 2: Continued from previous pages.

Locality			Horné Sŕnie				Lednica	nica				Kamenica	enica		
Grt No.	1	3	S	7	7	П	1	2	S	2	2	w	9	7	7
Position	rim	core	rim	core	rim	core	rim	core	core	core	core	core	core	core	rim
Grt type	3	9	7	7*	7	7*	7*	4	3	7	9	7	2	3	3
SiO_2	39.57	37.73	37.56	37.96	37.55	37.53	37.81	39.40	39.49	37.69	38.15	38.18	39.66	39.48	38.98
TiO_2	0.03	0.02	0.09	0.01	0.01	0.18	0.16	0.01	0.00	0.04	0.02	0.00	0.00	0.05	0.08
Al_2O_3	22.29	21.36	21.24	21.18	21.19	21.23	21.13	21.79	22.20	21.25	21.57	21.58	22.21	22.13	21.93
Cr_2O_3	90.0	0.00	0.01	0.03	0.00	0.03	0.04	0.00	90.0	0.04	0.02	0.08	0.01	0.02	0.08
$\mathrm{Fe_2O_{3calc}}$	0.00	0.00	0.00	0.40	0.12	0.00	80.0	0.74	60.0	0.00	0.00	0.00	0.37	0.19	0.00
FeOcalc	26.47	36.93	31.32	13.61	22.46	25.69	25.76	27.78	26.42	32.82	34.56	33.05	27.63	28.49	27.93
MnO	0.52	2.58	1.58	17.12	11.67	6.11	5.99	1.77	0.53	1.80	2.08	98.0	0.41	0.77	0.84
$M_{\rm gO}$	10.06	2.56	1.78	0.40	2.06	0.65	0.61	92.9	09.6	2.29	4.26	5.06	99.8	9.23	9.15
CaO	1.87	0.77	6.82	10.73	5.43	9.12	9.71	4.31	2.44	4.94	1.04	2.11	3.07	1.20	1.19
V_2O_3	0.00	0.01	0.00	0.00	0.00	0.01	0.00	0.00	0.00	0.01	0.00	0.00	0.00	0.00	0.00
Total	100.87	101.94	100.40	101.44	100.48	100.56	101.28	102.56	100.84	100.88	101.69	100.92	102.03	101.55	100.19
					ī	Formula normalization to 12 oxygens and 8 cations	lalization to	12 oxygens a	nd 8 cations						
Si	3.001	3.000	3.000	3.000	2.999	2.999	2.999	3.000	3.001	3.000	3.000	2.999	2.999	3.000	3.000
Ţi	0.002	0.001	90000	0.001	0.001	0.011	0.00	0.001	0.000	0.003	0.001	0.000	0.000	0.003	0.005
Al	1.992	2.001	1.999	1.973	1.994	1.999	1.975	1.956	1.989	1.994	1.999	1.997	1.980	1.982	1.990
Cr	0.003	0.000	0.001	0.002	0.000	0.002	0.003	0.000	0.003	0.003	0.001	0.005	0.001	0.001	0.005
${ m Fe}^{3+}$	0.000	0.000	0.000	0.024	0.007	0.000	0.005	0.043	0.005	0.000	0.000	0.000	0.021	0.011	0.000
Fe^{2+}	1.679	2.455	2.092	0.900	1.500	1.717	1.709	1.769	1.680	2.185	2.273	2.171	1.747	1.811	1.798
Mn	0.034	0.174	0.107	1.146	0.789	0.414	0.403	0.114	0.034	0.121	0.138	0.057	0.026	0.050	0.055
Mg	1.137	0.303	0.212	0.047	0.245	0.078	0.072	0.767	1.088	0.272	0.499	0.593	0.977	1.045	1.050
Ca	0.152	0.066	0.584	0.908	0.464	0.781	0.825	0.351	0.199	0.422	0.088	0.177	0.249	0.098	0.098
tot. cat.	8.000	8.000	8.000	8.000	8.000	8.000	8.000	8.000	8.000	8.000	8.000	8.000	8.000	8.000	8.000
tot. oxy.	12.000	12.002	12.006	12.000	12.000	12.011	12.000	12.000	12.000	12.002	12.001	12.000	12.000	12.000	12.002
)	3rt end members (mol %	ers (mol %)							
almandine	55.93	81.91	98.69	29.98	50.05	57.44	56.79	58.94	55.97	72.83	75.80	72.41	58.26	60.29	59.91
pyrope	37.88	10.11	7.07	1.56	8.18	2.60	2.41	25.55	36.26	6.07	16.65	19.77	32.56	34.80	35.00
grossular	5.06	2.18	19.44	29.86	15.42	25.95	27.19	11.45	09.9	14.02	2.92	5.90	8.21	3.23	3.25
spessartine	1.12	5.79	3.58	38.19	26.31	13.84	13.38	3.80	1.14	4.04	4.62	1.91	0.88	1.65	1.83
uvarovite	0.01	0.00	0.01	0.03	0.00	0.03	0.04	0.00	0.01	0.02	0.00	0.02	0.00	0.00	0.01
andradite	0.00	0.00	0.00	0.36	90.0	0.00	90.0	0.25	0.02	0.00	0.00	0.00	60.0	0.02	0.00
Ca-Ti Gt	0.00	0.00	0.05	0.01	0.00	0.14	0.13	0.00	0.00	0.02	0.00	0.00	0.00	0.00	0.01

Fe₂O_{3calc} and FeO_{calc} calculated from stoichiometry, Grt type = number of the parental rocks in the Figs. 8a,b, 7* — Grt probably from HP/LT metaultramafites.

tions can be interpreted as derived from at least two separate sources. The first source supplied the detritic material earlier, as it is identical with the source of Jurassic clastics in the Czorsztyn Unit. The source most likely represented magmatic and metamorphic rocks forming the Czorsztyn elevation. The heavy mineral assemblage derived from this source is dominated by garnet, with decreasing amounts of zircon, rutile and tourmaline (Aubrecht 1993, 2001). Composition of the detrital garnets is the same as of those presented in this paper (cf. Aubrecht & Méres 2001).

The second source is similar to the source of exotic clastics in the Albian of the Klape Unit and the Tatric and Fatric units of the Central Western Carpathians (Jablonský 1978, 1986; Mišík et al. 1980, 1981; Jablonský et al. 2001). The heavy mineral assemblages derived from this source are characterized by strong prevalence of spinels (mainly Cr-spinels) and zircon, followed by tourmaline and rutile. The sources of both assemblages are the subjects of long-lasting debates. The solution of this problem would provide answers to the crucial questions which remain in the Mesozoic paleogeography of the Western Carpathians.

Source of the garnets

Composition of the detrital garnets shows that they were derived from parental rocks such as UHP eclogites or garnet peridotites, HP eclogites and HP mafic granulites, felsic and intermediate granulites, gneisses and amphibolites metamorphosed under the transitional, granulite to amphibolite facies conditions and gneisses and amphibolites metamorphosed under amphibolite facies conditions. These rock types are typical of the polymetamorphosed complexes, in which the first metamorphic event took place under HP/UHP conditions. The metamorphic complex was then exhumed and retrogressively recrystallized under the granulite and amphibolite facies conditions. Such metamorphosed complexes are known in the European Variscides (e.g. Dora Maira Massif of the Western Alps, Bohemian Massif,

3: Representative microprobe analyses of Cr-spinels from the Czorstyn Unit (in wt. %). Formula is based on 3 cations.

Sample #2 #6 Analyse #2 #6 SiO ₂ 0.02 0.00 TiO ₂ 0.07 0.03 Al ₂ O ₃ 17.31 56.99 Co. Af 50.45 6.18	**																	
0.02 0.07 0.07 17.31	Ka	Kam-1				Hos-1		Led	-1		Jar-1			Vrs-1			$\overline{\text{Vrs-2}}$	
0.02 0.07 17.31	Н	#15	L#	8#	#17	#19	#21	#22	#23	#17	#19	#21	65#	09#	#64	#24	#26	#30
0.07		0.03	90.0	0.05	90.0	90.0	0.07	90.0	0.04	0.03	0.07	0.03	0.05	60'0	0.03	0.04	0.03	0.02
17.31		0.07	0.23	0.22	0.09	0.08	0.17	0.07	90.0	0.05	0.29	90.0	0.27	0.44	0.08	0.12	0.31	0.07
20.45		20.04	15.41	15.39	17.12	24.13	15.17	44.79	52.29	17.83	12.82	25.35	21.04	29.06	22.27	10.42	17.44	42.33
04.00		49.33	52.37	51.61	52.05	44.43	53.31	21.12	13.22	50.74	54.57	42.76	46.18	36.80	46.33	60.63	49.54	24.31
3.59		2.35	3.53	4.39	2.22	2.89	0.95	1.68	4.04	2.39	2.03	1.13	4.69	5.08	2.23	1.27	4.34	3.27
14.51		13.49	15.18	16.22	14.97	14.28	18.28	13.51	9.51	15.58	17.89	16.54	14.05	14.35	15.44	13.55	16.72	10.43
0.23		0.23	0.21	0.27	0.27	0.23	0.27	0.14	0.13	0.25	0.28	0.21	0.22	0.21	0.22	0.36	0.27	0.15
12.34		13.42	11.85	11.27	12.14	13.40	9.56	15.66	19.38	11.75	9.62	11.71	13.30	14.09	12.36	11.89	11.24	17.63
0.15		0.13	0.13	0.13	0.10	0.25	0.16	0.24	0.10	0.16	0.15	0.14	0.09	0.07	0.13	1.03	0.14	0.16
0.32		0.32	0.27	0.26	0.31	0.29	0.30	0.14	0.11	0.32	0.14	0.34	0.32	0.19	0.34	0.26	0.20	0.21
0.13		0.07	0.11	0.08	0.09	0.08	90.0	0.23	0.40	90.0	0.09	0.16	0.13	0.21	0.09	0.04	0.08	0.22
99.20		99.57	99.42	99.95	99.49	100.22	98.36	97.73	96.36	99.21	98.04	98.48	100.43	100.68	09.66	99.70	100.07	98.86
0.001	0.001	0.001	0.002	0.002	0.002	0.002	0.002	0.002	0.001	0.001	0.002	0.001	0.002	0.003	0.001	0.001	0.001	0.001
0.002		0.002	900.0	0.005	0.002	0.002	0.004	0.001	0.001	0.001	0.007	0.001	900.0	0.010	0.002	0.003	0.007	0.001
0.649		0.735	0.583	0.582	0.641	998.0	0.589	1.492	1.640	0.669	0.504	0.928	0.764	1.015	0.815	0.402	0.654	1.395
1.269		1.214	1.330	1.310	1.308	1.070	1.388	0.472	0.278	1.278	1.439	1.050	1.126	0.863	1.137	1.568	1.238	0.538
0.086		0.055	0.085	0.106	0.053	990.0	0.024	0.036	0.081	0.057	0.051	0.027	0.109	0.113	0.052	0.031	0.104	0.069
0.007		0.007	900.0	9000	0.007	900.0	0.007	0.003	0.002	0.007	0.003	0.007	0.007	0.004	0.007	900.0	0.004	0.004
2.013		2.013	2.011	2.011	2.013	2.012	2.013	2.005	2.004	2.013	2.006	2.014	2.013	2.007	2.014	2.011	2.008	2.008
0.386		0.351	0.408	0.436	0.398	0.364	0.503	0.319	0.212	0.415	0.499	0.430	0.362	0.356	0.401	0.371	0.445	0.244
9000		0.006	900.0	0.007	0.007	900.0	0.008	0.003	0.003	0.007	0.008	900.0	900.0	0.005	0.006	0.010	0.007	0.004
0.585		0.623	0.567	0.539	0.575	0.608	0.469	0.660	0.769	0.558	0.478	0.542	0.611	0.623	0.572	0.580	0.533	0.735
0.004		0.003	0.003	0.003	0.002	900.0	0.004	0.005	0.002	0.004	0.004	0.003	0.002	0.007	0.003	0.025	0.003	0.003
0.003		0.002	0.003	0.002	0.002	0.002	0.002	0.005	0.009	0.002	0.002	0.004	0.003	0.005	0.002	0.001	0.002	0.005
0.985		0.985	0.987	0.987	0.985	986.0	0.986	0.993	0.994	0.985	0.991	0.985	0.985	0.660	0.984	0.987	0.990	0.991
99		62	70	69	29	55	70	24	15	99	74	53	09	46	58	08	65	28
Mg# 60 78	74	99	58	55	59	63	48	29	78	57	49	56	63	64	59	19	55	75

 * Fe₂O₃ calculated from stoichiometry. Cr# = Cr/(Cr+Al); Mg# = Mg/(Mg+Fe²⁺).

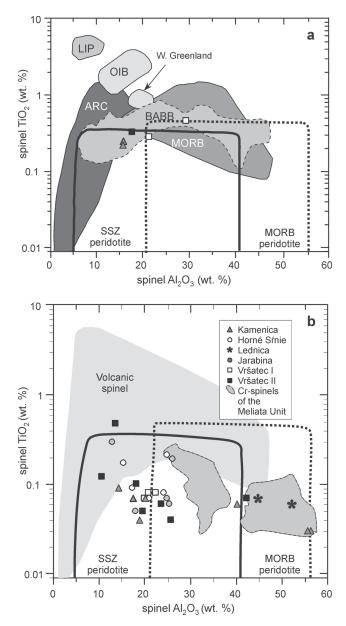


Fig. 9. Al_2O_3 vs. TiO_2 compositional relationships of the analysed spinel grains. For comparison, Cr-spinels from (grey fields with dotand dashed line) the Mesozoic ultramafic bodies of the Western Carpathians (Meliata Unit) are plotted (Mikuš & Spišiak 2007). The spinels are compared with compositional fields of spinel from volcanic rocks and mantle peridotites (according to Kamenetsky et al. 2001). a — peridotite spinels; b — volcanic spinels (MORB = mid-oceanic ridge basalts, SSZ peridotite = supra-subduction zone peridotite).

Massif Central, leptyno-amphibolite complex in the Western Carpathians) and in the Western Gneiss Region of the Norwegian Caledonides.

The detrital garnets presented in this paper have predominantly specific composition (almandine-pyrope and grossular-pyrope-almandine) which corresponds well with the detrital garnets from the Jurassic sandy limestones of the Czorsztyn Unit, but they were also found in the Jurassic limestones of the Klape Klippe and in the Manín Unit of the Pieniny Klippen Belt (Aubrecht & Méres 2000). Except for this zone, almand-

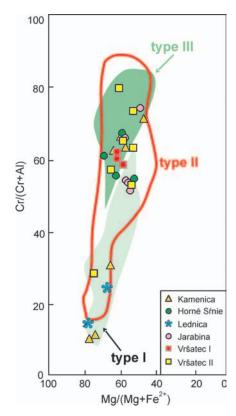


Fig. 10. Mg/(Mg+Fe²⁺) vs. Cr/(Cr+Al) diagram of the analysed spinels (after Dick & Bullen 1984).

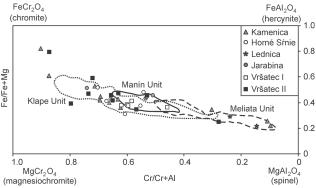


Fig. 11. Nomenclature and composition of spinels based on the classification of Deer et al. (1992). The studied spinels are compared with spinels of the Meliata Unit and adjacent tectonic units (Klape and Manín Units). The compared compositional fields are according to Mikuš (2005).

ine-pyrope garnets are also characteristic for other zones of the Western Carpathian externides. They were reported from the Cretaceous to Paleogene sediments of the Carpathian Flysch Zone (Otava et al. 1997, 1998; Salata 2004; Oszczypko & Salata 2005; Grzebyk & Leszczyński 2006). The data from the Flysch Zone are not restricted solely to garnets from heavy mineral assemblages but exotic granulitic pebbles (one of the potential source rocks) were reported from the Silesian Unit by Wieser (1985). Almandine-pyrope garnets are lacking in the crystalline rocks of the Western Carpathian internides

(Aubrecht & Méres 2000). Very similar pyrope-rich garnets are known from the metamorphic rocks (garnet peridotites, garnet pyroxenites, kyanite eclogites and granulites) of the Bohemian Massif (Scharbert & Carswell 1983; O'Brien & Vrána 1995; Medaris et al. 1995a,b, 1998, 2005, 2006a,b; O'Brien et al. 1997; Nakamura et al. 2004). Because of the presence of granulite-derived detritus, the crustal segments of the Western Carpathian externides, including the Pieniny Klippen Belt, were interpreted as being derived from the Moldanubian Zone of the Bohemian Massif (Aubrecht & Méres 1999, 2000). However, almandine-pyrope to garnets very rich in pyrope contents are also abundant in the Bathonian-Lower Callovian sands in the Cracow-Wieluń Upland which is an epi-Hercynian platform and was relatively stable during the Mesozoic (Aubrecht et al. 2007). These occurrences are too distant from the Moldanubian Zone. Apart from this zone, there are only two other known proximal occurrences of granulites and eclogites - the Góry Sowie Block and the Śnieźnik area complex in the Western Sudetes (Smulikowski 1967; Oberc 1972; Kryza et al. 1996; O'Brien et al. 1997). They are, however, too small to be a regionally important source of clastic material. Exotic, pyrope-almandinic garnets were also reported from the Carboniferous of the Moravo-Silesian Culm Basin (Otava & Sulovský 1998; Otava et al. 2000; Hartley & Otava 2001; Čopjaková et al. 2001, 2005). Some granulitic pebbles were also found in the Carboniferous sediments of the Upper Silesia Coal Basin (Paszkowski et al. 1995). In the Carboniferous clastics of the Moravo-Silesian Zone, the authors invariably derive the clastic material from the Moldanubian Zone of the Bohemian Massif (Paszkowski et al. 1995; Hartley & Otava 2001).

Source of the spinels

The presence and overall dominance of spinels in the heavy mineral assemblage of the Chmielowa Formation is surprising. They most likely represent clastics from a source which was different from the garnet source, although small part of the spinels might also be derived from the same metamorphic complex as the high-pyrope garnets, because Cr and Al spinels usually occur also in the metaperidotites, eclogites and polymetamorphosed equivalents of the granulite facies. However, such spinels would appear already in the Jurassic or Lower Cretaceous detritus-bearing sediments of the Czorsztyn units (Middle Jurassic and Valanginian crinoidal limestones) which is not the case (Łoziński 1959; Aubrecht 1993, 2001). Similarly unlikely is the possibility that originally rare, but resistant spinels were enriched by reworking and dissolution in the condensed facies overlying the paleokarst surface. The previous inherited assemblage, also containing less stable minerals, such as garnet and kyanite, bears no signs of depletion. Therefore, most of the spinels were probably derived from the source which could have been identical to the source of the Albian exotics in the Klape Unit of the Pieniny Klippen Belt and in the Tatric and Fatric units of the Central Western Carpathians. However, this source is unknown to date and many publications were already dedicated to this topic. The first research concerning West Carpathian exotics was made by Matějka & Andrusov (1931), Zoubek (1931) and Andrusov

(1938) who investigated the "Upohlav" conglomerates in the Pieniny Klippen Belt. Their source was interpreted as an exotic Pieniny Ridge (Andrusov 1938, 1945) which was later renamed by Birkenmajer (1988) as the Andrusov Ridge. According to Birkenmajer (1977, 1988), the Andrusov Ridge was placed south of the Kysuca-Pieniny Basin (passing to an oceanic crust) and north of the Central Western Carpathians. According to Marschalko (1986), the transport direction of the exotics in the Klape Unit was from south and south east. That would indicate position of the Klape Unit north of the Andrusov Ridge. This opinion was challenged by Birkenmajer (1988) who placed this unit south of the ridge. From the beginning, the researchers considered that all the exotic conglomerates were Senonian, but later works brought data about the earlier, Albian onset of the exotic sedimentation (e.g. Began et al. 1965; Samuel et al. 1972). The first Cr-rich spinels were even reported from the Barremian-Aptian limestone pebbles from the exotic conglomerates (Mišík et al. 1980), the same was reported from the Eastern Alps (Wagreich et al. 1995). Albian-Cenomanian exotic flysch (including exotic conglomerates) is also widespread in the Tatric and Fatric units of the Central Western Carpathians where it is named the Poruba Formation (Jablonský 1978, 1986). The transport directions in this unit, however, largely differ from those in the Klape Unit (Jablonský 1986). The data in the Tatric units are largely scattered but generally trough-parallel transport dominated, with some lateral transport directions coming from the south (in Nízke Tatry Mts). In the Fatric units (Krížna Nappe) there were both, southern and northern sources indicated by the measurements. Because of these facts, Mišík et al. (1980) suggested the presence of two additional exotic sources, the Ultratatric and the Ultrakrížna ridges, which made the paleogeographical situation quite complicated. Even earlier occurrences of exotic ophiolitic detritus (Cr-rich spinels) were indicated in the Hauterivian sandstone turbidites in the Fatric and Hronic (Choč Nappe) units (Jablonský 1992). Further to the south, Hauterivian to Albian flysches with Cr-rich spinels occur in the northern part of the Transdanubian Central Range (Árgyelán 1992, 1996; Császár & Árgyelán 1994), where the first Cr-rich spinels appeared already in the Upper Jurassic limestones of the Gerecse Mountains (Árgyelán & Császár 1998). This ophiolitic detritus was invariably derived from the suture of the Meliata Ocean which was open in the Middle Triassic and closed in the Late Jurassic. Even in the Middle Jurassic matrix of the Meliatic subduction melange, chrome spinels are present, although in minor amounts (Mock et al. 1998). The Meliata suture zone is situated south of the Central Western Carpathians and is considered to be a boundary between them and the Inner Western Carpathians further to the south. The Andrusov Ridge was supposed to be situated north of the Central Western Carpathians and was considered to be an accretionary wedge formed by subduction of the younger, Penninic-Vahic Ocean (e.g. Mahel 1981, 1989; Birkenmajer 1988). The resedimented ophiolitic remnants in the Pieniny Klippen Belt were then considered to represent another important suture zone in the Western Carpathians. However, the situation with the Andrusov Ridge is more complex. Pebbles of basaltic volcanics of the Late Jurassic-Early Cretaceous K-Ar age (Rybár & Kantor 1978; Birkenmajer & Pécskay 2000)

would fit the Penninic ophiolites. Some exotics were apparently derived from the Carpathian Foreland, for example Namurian black coal (Havlena 1956; Šilar 1956) or non-metamorphosed Devonian limestone (Tomaś et al. 2004). Along with the above mentioned rock types, there are many exotics which seem to be derived from more southern zones representing the Inner Western Carpathians and even Dinarides. There are pebbles from blocks of southern types of Triassic, such as the Wetterstein-type platform limestones typical for the Silicic units; exotic granitic pebbles (the so-called Upohlav-type) are the most similar to those of A-type granites, as in the Turčok or Velence Massif (Uher & Marschalko 1993; Uher & Pushkarev 1994; Uher et al. 1994; Uher & Broska 1996). The Devonian limestone pebbles mentioned above might be alternatively derived from a more southern source, such as the Transdanubian Central Range. Very characteristic are deep-water to oceanic Triassic sediments indicating their relationship with the Meliata Ocean (Mišík et al. 1977; Birkenmajer et al. 1990). The Triassic deep-sea deposits are even older (Lower Anisian) than those found in the Meliata Unit. Moreover, radiometric datings of some glaucophanite pebbles showed Jurassic age of metamorphism which is in accordance with the closure of the Meliata Ocean (Dal Piaz et al. 1995). Meliata-like elements in the exotic conglomerates led to speculations about proximity of the Meliata and Oravic domains (e.g. Mišík 1978; Mišík & Sýkora 1981), although later some authors favoured an alternative explanation about two different Triassic troughs south and north of the Central Western Carpathians (Birkenmajer et al. 1990). In the Eastern Alps, where the situation of the exotics is very similar to the Western Carpathians, there is also a long lasting debate about the northern (Penninic) and southern (Meliata-Vardar) sources of ophiolite detritus in Cretaceous sediments (e.g. Decker et al. 1987; Pober & Faupl 1988; Faupl & Pober 1991; Faupl & Wagreich 1992; Wagreich et al. 1995; Eynatten & Gaupp 1999). An attempt to unify both sources led Plašienka (1995, 1996) to a radical opinion that the Klape Unit belongs to the Fatric domain and its exotic flysches represent just a proximal part of the Poruba Formation turbiditic fan. There are, however, many counterarguments against this opinion (Mišík 1996). The data presented in this paper also contradict this theory.

New paleogeographical model of the Pieniny Klippen Belt

In spite of the still unknown source of the ophiolite detritus, in most reconstructions it is placed much further south than the presumed sedimentary area of the Czorsztyn Unit. The reconstruction of the Oravic (Pienidic) domain made by Birkenmajer (1977) was accepted with small modifications up to the present time. However, in the light of the presence of the Cr-rich spinels in the Albian sediments of the Czorsztyn Unit, this reconstruction is problematic. According to this concept, the Czorsztyn Unit sedimented on an isolated swell which was separated in the Cretaceous from the Carpathian internides by the so-called Kysuca-Pieniny Trough, which in later interpretations of Birkenmajer (1988) was considered one of the branches of the Penninic Ocean. In the Albian, the input of exotics (including ophiolite detritus) was concentrated only in the more southern units (in the sense of previous reconstruc-

tions), such as the Klape Unit, Tatric and Fatric units (see above). Moreover, the first sandstone turbidites also appeared in the Upper Albian of the Manín Unit (Marschalko & Rakús 1997). However from the Oravic units they were known only from the Coniacian-Santonian Sromowce Formation of the Kysuca-Pieniny Unit. Although there is a rare occurrence of Albian flysch (Trawne Member) mentioned from the Kysuca Unit by Birkenmajer (1987) it is not clear whether it bears some exotics. In the Turonian sandstone flysch (Snežnica Formation), there is still lack of Cr-rich spinels (Łoziński 1959; Aubrecht — unpublished data). This is the reason why the latest Aptian appearance of ophiolitic detritus in the Czorsztyn Unit is so surprising. The question is: How can this detritus, derived from the south, reach an isolated elevation surrounded by deep troughs? The Czorsztyn Unit in the Cretaceous was still situated on an elevated area, as indicated by Aubrecht et al. (2006). However, the presence of exotic ophiolitic detritus indicates that it was not an isolated elevation but this sedimentary area must have been adjacent to the exotic source.

For these reasons, we propose an alternative paleogeographical model of the Pieniny Klippen Belt evolution (Figs. 12, 13). Middle Jurassic Penninic rifting caused detachment of the Oravic segment from its position in continuation of the Moldanubian Zone of the Bohemian Massif. The SW-NE orientation of the initial rifting corresponds to many paleogeographical reconstructions (see discussion in Aubrecht & Túnyi 2001). Derivation from the Moldanubian Zone is based on the garnet compositions presented by Aubrecht & Méres (2000) and in this paper. The Oravic segment was originally situated in lateral continuation of the Central and Inner West Carpathian segments (Michalík 1994). In an earlier period the Triassic Meliata Ocean was situated south of both segments. This ocean was closed in the Late Jurassic when the crustal segments derived from the North-European Platform collided with South-Alpine/Dinaridic segments. Remnants of the ocean were arranged in subduction melange along the Meliata suture zone. During the Cretaceous, the amalgamated blocks were further rotated clockwise to the final NW-SE orientation (for the pre-Paleogene orientation of the Central Western Carpathians, see Túnyi & Márton 2002 and Csontos & Vörös 2004). The rotation caused detachment of the Oravic segment from its lateral position and its relative lateral shift along the northern margin of the Central Western Carpathians. The Meliatic melange was then secondarily placed in the zone between the Oravic segment and the Central Western Carpathians where it formed an elevated ridge (the exotic Andrusov Ridge) which was the source of exotic pebbles and ophiolitic detritus, feeding simultaneously the Klape, Tatric and Fatric units on the SW and the Oravic units on the NE. Such arrangement of the exotic source fits well with the conclusions of Marschalko (1986) who suggested that the exotic ridge represented a long-lasting elevation formed in a strike-slip zone rather than compressional wedge which would be destroyed in a short time. Early presence of the ophiolitic detritus in the Czorsztyn Unit indicates that it was closer to the exotic ridge and no depression occurred between them, which would prevent transport of this material to the Czorsztyn sedimentary area. The ophiolitic material (dominated by spinels) was mixed with the material from the still emerged Czorsztyn

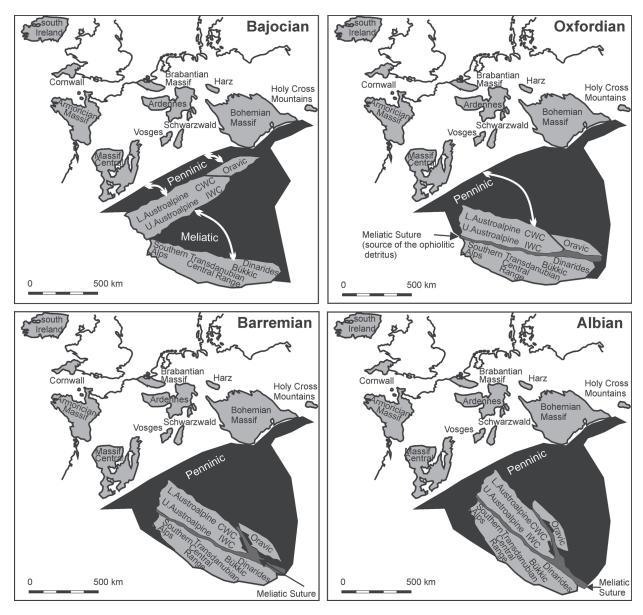


Fig. 12. New proposed paleogeographical scheme of the Pieniny Klippen Belt (Middle Jurassic to Early Cretaceous) evolution in the context of the other Alpine-Carpathian units (see the comments in the text). Abbreviations: L. Austroalpine = Lower Austroalpine, U. Austroalpine = Upper Austroalpine, CWC = Central Western Carpathians, IWC = Inner Western Carpathians.

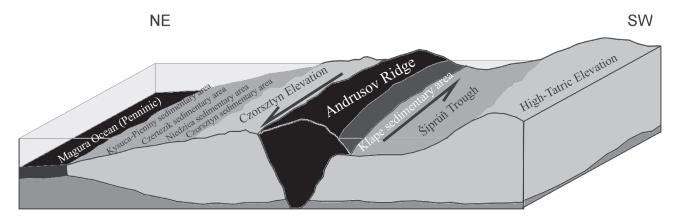


Fig. 13. New proposed paleogeographical reconstruction of the Pieniny Klippen Belt units in the Albian.

Swell (garnet-dominated heavy mineral assemblages). The elevation difference between the Czorsztyn and the exotic Andrusov Ridge was not big and only relatively fine detritus was transported to the Czorsztyn sedimentary area (both, Jurassic and Cretaceous clastics in the Czorsztyn Unit are of the same size — maximum 2–3 cm pebbles). On the contrary, the exotic pebbles in the Klape and Tatric units reach size from some decimeters to meters.

This paleogeographical reconstruction requires radical change in the interpretation of the Oravic zonation (Fig. 13). In the new interpretation we keep the original arrangement of Birkenmajer (1977) (with slight modification of Wierzbowski et al. 2004) but the entire orientation of the Oravic segment should be reversed by 180°. This means that the Kysuca-Pieniny sedimentary area would continue to the Magura Ocean and no trough existed between the Central Western Carpathians and the Czorsztyn Swell. The northward arrangement of the Oravic units is more logical as the SE-NW oriented extension (rifting) usually causes crustal block tilting in which the riftward side is steeper and the landward side dips more gently (the reconstruction of Birkenmajer 1977 shows the opposite). Therefore, there was much larger space on the landward (generally northern) side to arrange all the gradually deepening Oravic units.

Conclusions

- 1. Heavy mineral analysis of the Upper Aptian-Albian sediments from the Chmielowa Formation of the Czorsztyn Unit of the Pieniny Klippen Belt shows a dominance of spinels and garnets over zircon, rutile and tourmaline.
- 2. The composition of majority of the detrital garnets shows that they were derived from primary HP/UHP parental rocks which were recrystallized under granulite and amphibolite facies conditions. Such garnets are of exotic origin but the same were found in the Jurassic clastics of the Czorsztyn Unit. Therefore, garnets despite being exotic, are considered to be derived from the presently non-existing crystalline rocks of the Oravic crustal segment.
- 3. Detrital spinels are a new element in the Aptian/Albian Oravic paleogeography. They were most likely derived from the same exotic sources as clastics of the Klape, Tatric and Fatric units. The presence of ophiolitic detritus in the sediments which sedimented on the Czorsztyn Elevation infer that this elevation was not isolated from the exotic source by deeper troughs but it was in close vicinity to it. A small part of the spinels might also be derived from the same metamorphic complex as the high-pyrope garnets.
- 4. A new paleogeographical model for the Pieniny Klippen Belt is proposed: The Oravic segment was derived from the Moldanubian Zone of the Bohemian Massif by the Middle Jurassic rifting. The rifting caused block tilting where most of the Oravic units were arranged north of the Czorsztyn Swell, dipping to the Magura (Penninic) Ocean. The Oravic segment was situated in the lateral continuation of the Central and Inner Western Carpathians. Later clockwise rotation caused detachment of the Oravic segment, which was laterally shifted in front of the Central Western Carpathians, together with rem-

nants of the Meliata suture zone. The latter served as a source of the exotics to the Klape, Tatric, Fatric and Oravic units.

Acknowledgments: The authors wish to express their thanks to the reviewers doc. Pavel Uher (Comenius University, Slovakia), prof. Peter Faupl (Vienna University, Austria), as well as to the GC responsible editor prof. Dušan Plašienka for their thorough reviews, which considerably improved the quality of this paper. This work was financially supported by the Slovak Research and Development Agency under the contracts No. APVV-0571-06, 0465-06, 0279-07 and VEGA grant agency by Grants No. 1/4035/07 and 1/4039/07.

References

- Andrusov D. 1938: Geological research of the Inner Klippen Belt, Western Carpathians. Part III (Tectonics). *Rozpr. St. Geol. Úst. ČSR* 9, 1-135 (in Czech and French).
- Andrusov D. 1945: Geological research of the Inner Klippen Belt, Western Carpathians. Part IV (Stratigraphy of the Dogger and Malm), Part V (Stratigraphy of the Cretaceous). *Práce Štát. Geol. Úst.* 13, 1–176 (in Slovak).
- Aubrecht R. 1993: Clastic admixture in Dogger crinoidal limestones of Czorsztyn Unit. Geol. Carpathica 44, 105-111.
- Aubrecht R. 2001: Jurassic heavy mineral distribution provinces of the Western Carpathians. *Miner. Slovaca* 33, 473-486.
- Aubrecht R. & Méres Š. 1999: Possible Moldanubic provenance of the Pieniny Klippen Belt crystalline basement deduced from detrital garnets. *Geol. Carpathica*, *Spec. Issue* 50, 13–14.
- Aubrecht R. & Méres Š. 2000: Exotic detrital almandine-pyrope garnets in the Jurassic sediments of the Pieniny Klippen Belt and Tatric Zone: where did they come from? *Miner. Slovaca* 32, 17-28.
- Aubrecht R. & Túnyi I. 2001: Original orientation of neptunian dykes in the Pieniny Klippen Belt (Western Carpahtians): the first results. Contr. Geophys. Geodes. 31, 3, 557-578.
- Aubrecht R., Krobicki M., Sýkora M., Mišík M., Boorová D., Schlögl J., Šamajová E. & Golonka J. 2006: Early Cretaceous hiatus in the Czorsztyn Succession (Pieniny Klippen Belt, Western Carpathians): submarine erosion or emersion? *Ann. Soc. Geol. Pol.* 76, 161-196.
- Aubrecht R., Méres Š., Gradziński M. & Sýkora M. 2007: Provenance of detritic garnets in the Middle Jurassic clastic sediments of the Cracow Region. *Miner. Pol., Spec. Pap.* 31, 47–52.
- Árgyelán B.G. 1992: Chemical investigations of detrital chromian spinels of Cretaceous clastic formations of the Gerecse Mountains, Hungary. *Terra Abstr.* 4, Suppl. 2, p. 3.
- Árgyelán B.G. 1996: Geochemical investigations of detrital chrome spinels as a tool to detect an ophiolitic source area (Gerecse Mts. Hungary). *Acta Geol. Hung.* 39, 341–368.
- Árgyelán G. & Császár G. 1998: Detrital chrome spinels in Jurassic formations of the Gerecse Mountains. Földt. Közl. 128, 321–360.
- Began A., Borza K., Salaj J. & Samueal O. 1965: On the age of the Upohlava Conglomerates. *Geol. Práce, Spr.* 36, 123–138.
- Birkenmajer K. 1977: Jurassic and Cretaceous lithostratigraphic units of the Pieniny Klipen Belt, Carpathians, Poland. *Stud. Geol. Pol.* 45, 1–158.
- Birkenmajer K. 1987: The Trawne Member (Upper Albian-Upper Cenomanian) a flysch development in the Branisko Nappe, Pieniny Klippen Belt, Carpathians. *Stud. Geol. Pol.* 92, 29-40.
- Birkenmajer K. 1988: Exotic Andrusov Ridge: its role in plate-tectonic evolution of the West Carpathian foldbelt. Stud. Geol. Pol. 91, 7-92.

- Birkenmajer K. & Pécskay Z. 2000: Early Cretaceous K-Ar age of a large basalt olistolith at Biala Woda, Pieniny Klippen Belt, West Carpathians, Poland. *Stud. Geol. Pol.* 117, 27–35.
- Birkenmajer K., Kozur H. & Mock R. 1990: Exotic Triassic pelagic limestone pebbles from the Pieniny Klippen Belt of Poland: a further evidence for early Mesozoic rifting in West Carpathians. *Ann. Soc. Geol. Pol.* 60, 3-44.
- Császár G. & Árgyelán B.G. 1994: Stratigraphical and micromineralogical investigation of Lower Cretaceous sediments in Gerecse Mts. Hungary. Cretaceous Research 15, 417-434.
- Csontos L. & Vörös A. 2004: Mesozoic plate tectonic reconstruction of the Carpathian region. *Palaeogeogr. Palaeoclimatol. Palaeoecol.* 210, 1–56.
- Čopjaková R., Sulovský P. & Otava J. 2001: Utilization of detrital garnet chemistry for determination of the provenance and lithostratigraphy of the Culm of Drahany Upland. *Miner. Slovaca* 33, 5, 509–511 (in Czech).
- Čopjaková R., Sulovský P. & Paterson B.A. 2005: Major and trace elements in pyrope-almandine garnets as sediment provenance indicators of the Lower Carboniferous Culm sediments, Drahany Uplands, Bohemian Massif. *Lithos* 82, 51-70.
- Dal Piaz G.V., Martin S., Villa I.M., Cosso G. & Marschalko R. 1995: Late Jurassic blueschist facies pebbles from the Western Carpathian orogenic wedge and paleostructural implications for Western Tethys evolution. *Tectonics* 14, 874–885.
- Decker K., Faupl P. & Müller A. 1987: Synorogenic sedimentation on the Northern Calcareous Alps during the Early Cretaceous. In: Flügel H.W. & Faupl P. (Eds.): Geodynamics of the Eastern Alps. *Deuticke*, Wien, 126-141.
- Deer W.A., Howie R.A. & Zussman J. 1992: An introduction to the rock-forming minerals (2nd Edition). *Longman*, England, 1–696.
- Dick H.J.B. & Bullen T. 1984: Chromian spinel as a petrogenetic indicator in abyssal and Alpine-type peridotites and spatially associated lavas. *Contr. Mineral. Petrology* 86, 54-76.
- Eynatten H.V. & Gaupp R. 1999: Provenance of Cretaceous synorogenic sandstones in the Eastern Alps: constraints from framework petrography, heavy mineral analysis and mineral chemistry. *Sed. Geol.* 124, 81-111.
- Faryad S.W. & Vozárová A. 1997: Geology and metamorphism of the Zemplinicum basement unit (Western Carpathians). In: Grecula P., Hovorka D. & Putiš M. (Eds.): Geological evolution of the Western Carpathians. *Mineralia Slovaca—Monograph*, Bratislava, 351-358.
- Faryad S.W., Ivan P. & Jacko S. 2005: Metamorphic petrology of metabasites from the Branisko and Čierna hora Mountains (Western Carpathians Slovakia). Geol. Carpathica 56, 3-16.
- Faupl P. & Pober E. 1991: Zur Bedeutung detritischer Cromspinelle in den Ostalpen: Ophiolitischer Detritus aus der Vardarsutur. In: Lobitzer H. & Császár G. (Eds.): Jubiläumsschrift 20 Jahre Geologische Zusammenarbeit Österreich-Ungarn. Teil 1, Geologische Bundesanstalt. Wien. 133-143.
- Faupl P. & Wagreich M. 1992: Cretaceous flysch and pelagic sequences of the Eastern Alps: Correlations, heavy minerals, and palaeogeographical implications. *Cretaceous Research* 13, 387-403.
- Grzebyk J. & Leszczyński S. 2006: New data on heavy minerals from the Upper Cretaceous-Paleogene flysch of the Beskid Śląski Mts. (Polish Carpathians). *Geol. Quart.* 50, 265–280.
- Hartley A.J. & Otava J. 2001: Sediment provenance in a deep marine foreland basin: the Lower Carboniferous Culm Basin, Czech Republic. J. Geol. Soc. London 158, 137–150.
- Havlena V. 1956: Plant spores from Carboniferous pebbles of cannel coal from the Carpathian Cretaceous. *Čas. Min. Geol.* 1, 344–351 (in Czech with English summary).
- Hollister L.S. 1966: Garnet zoning: an interpretation based on the Rayleigh fractionation model. *Science* 154, 1647–1651.

- Hovorka D. & Méres Š. 1990: Clinopyroxene-garnet metabasites from the Tribeč Mts. (Central Slovakia). *Miner. Slovaca* 22, 533–538 (in Slovak with English summary).
- Hovorka D. & Méres Š. 1991: Pre-Upper Carboniferous gneisses of the Strážovské vrchy Upland and the Malá Fatra Mts. (the Western Carpathians). Acta Geol. Geogr. Univ. Com., Geol. 46, 103–169.
- Hovorka D. & Spišiak J. 1997: Medium-grade metamorphics of the Gemeric unit (central Western Carpathians). In: Grecula P., Hovorka D. & Putiš M. (Eds.): Geological evolution of the Western Carpathians. *Mineralia Slovaca—Monograph*, Bratislava, 315–332.
- Hovorka D., Méres Š. & Caňo F. 1992: Petrology of the garnet clinopyroxene metabasites from the Malá Fatra Mts. *Miner. Slovaca* 24, 45-52 (in Slovak with English summary).
- Hovorka D., Méres Š. & Krištín J. 1987: Garnets from paragneisses of the central zone of the West Carpathians. *Miner. Slovaca* 19, 4, 289–309.
- Jablonský J. 1978: Contribution to the knowledge of the Zliechov Series Albian in the Strážovské vrchy Mts. In: Vozár J. (Ed.): Paleogeographic development of the Western Carpathians. $GUD\tilde{S}$. Bratislava, 175–188 (in Slovak).
- Jablonský J. 1986: Sedimentological study of the Poruba Formation (Albian-Cenomanian) of the Tatric and Zliechov sequences. *Unpubl. PhD. Thesis: Comenius University*, Bratislava, 1-211 (in Slovak).
- Jablonský J. 1992: Rossfeld Formation in Krížna and Choč nappes, Western Carpathians. Terra Abstr. 4, Suppl. 2, p. 37.
- Jablonský J., Sýkora M. & Aubrecht R. 2001: Detritic Cr-spinels in Mesozoic sedimentary rocks of the Western Carpathians (overview of the latest knowledge). *Miner. Slovaca* 33, 487-498 (in Slovak with English summary).
- Janák M. & Lupták B. 1997: Pressure-temperature conditions of high grade metamorphism and migmatitization in the Malá Fatra crystalline complex, the Western Carpathians. *Geol. Carpathica* 48, 5, 287–302.
- Janák M., O'Brien P.J., Hurai V. & Reutel Ch. 1996: Metamorphic evolution and fluid composition of garnet-clinopyroxene amphibolites from the Tatra Mts., Western Carpathians. *Lithos* 39, 57-79.
- Janák M., Plašienka D., Frey M., Cosca M., Schmidt S.T., Lupták B. & Méres Š. 2001: Cretaceous evolution of a metamorphic core complex, the Veporic unit, Western Carpathians (Slovakia): P-T conditions and in situ ⁴⁰Ar/J³⁹Ar UV laser probe dating of metapelites. *J. Metamorph. Geology* 19, 197–216.
- Janák M., Méres Š. & Ivan P. 2007: Petrology and metamorphic P-T conditions of eclogites from northern Veporic Unit (Western Carpathians, Slovakia). Geol. Carpathica 58, 2, 121-131.
- Janoušek V., Gerdes A., Vrána S., Finger F., Erban V., Friedl G. & Braithwaite C.J.R. 2006: Low-pressure granulites of the Lišov Massif, Southern Bohemia: Viseán metamorphism of Late Devonian plutonic arc rocks. J. Petrology 47, 4, 705-744.
- Janoušek V., Krenn E., Finger F., Míková J. & Frýda J. 2007: Hyper-potassic granulites from the Blanský les Massif (Moldanubian Zone, Bohemian Massif) revisited. J. Geosci. 52, 73-112.
- Kamenetsky V.S., Crawford A.J. & Meffre S. 2001: Factors controlling chemistry of magmatic spinel: an empirical study of associated olivine, Cr-spinel and melt inclusion from primitive rocks. *J. Petrology* 42, 655-671.
- Korikovsky S.P., Dupej J., Boronikhin V.A. & Zinovieva N.G. 1990: Zoned garnets and their equilibria in mica schists and gneisses of Kohút crystalline complex, Hnúšťa region, Western Carpathians. Geol. Zbor. Geol. Carpath. 41, 99-124.
- Kretz R. 1983: Symbols for rock forming minerals. Amer. Mineralogist 68, 277–279.
- Krogh Ravna E.J. & Terry M.P. 2004: Geothermobarometry of UHP and HP eclogites and schists an evaluation of equilibria

- among garnet-clinopyroxene-kyanite-phengite-coesite/quartz. *J. Metamorph. Geology* 22, 579–592.
- Kryza R., Pin C. & Vielzeuf D. 1996: High-pressure granulites from the Sudetes (south-west Poland): evidence of crustal subduction and collisional thickening in the Variscan Belt. *J. Metamorph. Geology* 14, 531–546.
- Lenaz D., Kamenetsky V.S., Crawford A.J. & Princivalle F. 2000: Melt inclusion in detrital spinel from the SE Alps (Italy-Slovenia): a new approach to provenance studies of sedimentary basins. Contr. Mineral. Petrology 139, 748-758.
- Lexa J., Bezák V., Elečko M., Eliáš M., Konečný V., Less Gy., Mandl G.W., Mello J., Pálenský P., Pelikán P., Polák M., Potfaj M., Radócz Gy., Ryłko W., Schnabel G.W., Stráník Z., Vass D., Vozár J., Zelenka T., Biely A., Császár G., Čtyroký P., Kaličiak M., Kohút M., Kovács S., Mackiv B., Maglay J., Nemčok J.†, Nowotny A., Pentelényi L., Rakús M. & Vozárová A. 2000: Geological map of Western Carpathians and adjacent areas, 1:500,000. Ministry of the Environment of Slovak Republic, Geological Survey of Slovak Republic, Bratislava.
- Łoziński J. 1959: Heavy minerals of the Lower and Middle Cretaceous sandstones in the Pieniny Klippen Belt. Ann. Soc. Geol. Pol. 29, 119-125.
- Mahel M. 1981: Penninic units in the Western Carpathians from the point of view of global tectonics. *Miner. Slovaca* 13, 289–306 (in Slovak with English summary).
- Mahel M. 1989: Pieniny Klippen Belt from the geodynamic model aspect. *Miner. Slovaca* 21, 99-108 (in Slovak with English summary).
- Marschalko R. 1986: Evolution and geotectonic consequence of the Cretaceous flysch of the Pieniny Klippen Belt. *Publ. Veda*, Bratislava, 1–137 (in Slovak with Russian and English summaries).
- Marschalko R. & Rakús M. 1997: Development of the Cretaceous flysch in the Klape unit and the recyclicity problem of the clastic material. In: Plašienka D., Hók J., Vozár J. & Elečko M. (Eds.): Alpine evolution of the Western Carpathians and related areas. *Internat. Conf., Sept. 1997, Introduct. articles to the excursion, GS SR, D. Štúr Publ.*, Bratislava, 71–78.
- Massonne H.J. & Bautsch H.J. 2004: Ultrahigh and high pressure rocks of Saxony. In: 32nd IGC, Florence-Italy, August 20-28, 2004, Field Trip Guide Book B21, 2, 1-36.
- Matějka A. & Andrusov D. 1931: Aperçu de la géologie des Carpathes occidentales de la Slovaquie centrale et les régions avoisinants. Knih. St. Geol. Úst. ČSR 13A, 19-163.
- Medaris L.G. Jr., Beard B.L., Johnson C.M., Valley J.W., Spicuzza M.J., Jelínek E. & Mísař Z. 1995a: Garnet pyroxenite and eclogite in the Bohemian Massif: Geochemical evidence for Variscan recycling of subducted lithosphere. *Geol. Rdsch.* 84, 489–505.
- Medaris L.G. Jr., Jelínek E. & Mísař Z. 1995b: Czech eclogites: Terrane settings and implications for Variscan tectonic evolution of the Bohemian Massif. *Eur. J. Mineral.* 7, 7-78.
- Medaris L.G., Fournelle J.H., Ghent E.D., Jelínek E. & Mísař Z. 1998: Prograde eclogites in the Gföhl Nappe, Czech Republic: new evidence on Variscan high-pressure metamorphism. J. Metamorph. Geology 16, 563–576.
- Medaris L.G. Jr., Wang H., Jelínek E., Mihaljevič M. & Jakeš P. 2005: Characteristics and origins of diverse Variscan peridotites in the Gföhl nappe, Bohemian Massif, Czech Republic. *Lithos* 82, 1-23.
- Medaris L.G., Beard B.L. & Jelinek E. 2006a: Mantle-derived, UHP garnet pyroxenite and eclogite in the Moldanubian Gföhl Nappe, Bohemian Massif: A geochemical review, new P-T determinations, and tectonic interpretation. *Int. Geol. Rev.* 48, 765–777.
- Medaris L.G. Jr., Ghent E.D., Wang H.F., Fournelle J.H. & Jelínek E. 2006b: The Spačice eclogite: Constraints on the P-T-t history of the Gföhl granulite terrane, Moldanubian Zone, Bohemian Massif. *Miner. Petrology* 86, 203–220.

- Messiga B. & Bettini E. 1990: Reactions behaviour during kelyphite and symplectite formation: a case study of mafic granulites and eclogites from the Bohemian Massif. Eur. J. Mineral. 2, 125–144.
- Méres Š. 2008: Garnets important information resource about source area and parental rocks of the siliciclastic sedimentary rocks. In: Jurkovič Ľ. (Ed.): Conference "Cambelove dni 2008". Abstract Book, Comenius Univ., Bratislava, 37-43 (in Slovak with English abstract).
- Méres Š. & Hovorka D. 1989: Metamorphic development of gneisses in the Suchý, Malá Magura and Malá Fatra Mts. (Central Slovakia). *Miner. Slovaca* 21, 3, 203–216 (in Slovak with English summary).
- Méres Š. & Hovorka D. 1991: Geochemistry and metamorphic evolution of the Kohút crystalline complex mica schists (the Western Carpathians). Acta Geol. Geogr. Univ. Com. Geol. 47, 15–66.
- Méres Š., Ivan P. & Hovorka D. 2000: Garnet-pyroxene metabasites and antigorite serpentinites — evidence of the leptyno-amphibolite complex in the Branisko Mts. (Tatric Unit, Central Western Carpathians). *Miner. Slovaca* 32, 479–486 (in Slovak with English summary).
- Michalík J. 1994: Notes on the Paleogeography and Paleotectonics of the Western Carpathian area during the Mesozoic. *Mitt. Öster. Geol. Gessell.* 86, 101–110.
- Mikuš T. 2005: Cr-spinels from the Mesozoic sequences of the Western Carpathians. *Phd Thesis, SAS*, Bratislava, 1–110.
- Mikuš T. & Spišiak J. 2007: Chemical composition and alteration of Crspinels from Meliata and Penninic serpentinized peridotites (Western Carpathians and Eastern Alps). Geol. Quart. 51, 257–270.
- Mišík M. 1978: Some paleogeographic problems of the Pieniny Klippen Belt. In: Vozár J. (Ed.): Paleogeographic development of the Western Carpathians. GÚDŠ, Bratislava, 147–159 (in Slovak).
- Mišík M. 1996: About the sedimentary area of the Klape Unit. *Miner. Slovaca* 28, 73–75 (in Slovak).
- Mišík M. & Sýkora M. 1981: Pieniny exotic ridge reconstructed from pebbles of carbonate rocks of Cretaceous conglomerates of the Pieniny Klippen Belt and Manín Unit. Západ. Karpaty, Sér. Geol. 7, 7-111 (in Slovak with English summary).
- Mišík M., Jablonský J., Fejdi P. & Sýkora M. 1980: Chromian and ferrian spinels from Cretaceous sediments of the West Carpathians. *Miner. Slovaca* 12, 209–228.
- Mišík M., Jablonský J., Fejdi P. & Sýkora M. 1981: Spinels from Cretaceous sediments of the Western Carpathians. Folia Fac. Sci. Nat. Univ. Purk. Brun. 22, Geologia 3, 95-99 (in Slovak).
- Mišík M., Mock R. & Sýkora M. 1977: Die Trias der Klippenzone der Karpaten. *Geol. Zbor. Geol. Carpath.* 28, 27–70.
- Mock R., Sýkora M., Aubrecht R., Ožvoldová L., Kronome B., Reichwalder P. & Jablonský J. 1998: Petrology and stratigraphy of the Meliaticum near the Meliata and Jaklovce Villages, Slovakia. Slovak Geol. Mag. 4, 223–260.
- Nakamura D., Svojtka M., Naemura K. & Hirajima T. 2004: Very high-pressure (>4 GPa) eclogite associated with the Moldanubian Zone garnet peridotite (Nové Dvory, Czech Republic). J. Metamorph. Geology 22, 593–603.
- Oberc J. 1972: Geological structure of Poland. Tectonics 2. *Wydaw. Geol.*, Warszawa, 1–307 (in Polish).
- O'Brien P.J. & Vrána S. 1995: Eclogites with a short-lived granulite facies overprint in the Moldanubian Zone, Czech Republic: petrology, geochemistry and diffusion modeling of garnet zoning. *Geol. Rdsch.* 84, 473-488.
- O'Brien P.J., Kröner A., Jaeckel P., Hegner E., Żelaźniewicz A. & Kryza R. 1997: Petrological and isotopic studies on Paleozoic high-pressure granulites, Góry Sowie Mts, Polish Sudetes. J. Petrology 38, 433-456.
- Oszczypko N. & Salata D. 2005: Provenance analyses of the Late Cretaceous-Palaeocene deposits of the Magura Basin (Polish Western Carpathians) — evidence from a study of the heavy

- minerals. Acta Geol. Pol. 55, 237-267.
- Otava J. & Sulovský P. 1998: Detrital garnets and chromites from the Ksiaz Formation, Swiebodzice Depression: implications for the Variscan evolution of Sudetes. *Geolines* 6, 49–50.
- Otava J., Krejčí O. & Sulovský P. 1997: The first results of study of garnet chemistry from the sandstones of the Rača Unit of the Magura Flysch. Geol. Výzk. Mor. Slez. 1996, 39-42 (in Czech).
- Otava J., Sulovský P. & Krejčí O. 1998: The results of chemistry of detrital garnets from the Cretaceous sediments of the Rača Unit, Magura Group. *Geol. Výzk. Mor. Slez. 1997*, 1012 (in Czech).
- Otava J., Sulovský P. & Čopjaková R. 2000: Changes in provenance of greywackes from the Drahany Culm Basin: statistical evaluation. *Geol. Výzk. Mor. Slez. 1999*, 94–98 (in Czech).
- Paszkowski M., Jachowicz M., Michalik M., Teller L., Uchman A. & Urbanek Z. 1995: Composition, age and provenance of gravelsized clasts from the Upper Carboniferous of the Upper Silesia Coal Basin (Poland). Stud. Geol. Pol. 108, 45–127.
- Plašienka D. 1995: Mesozoic evolution of Tatric units in the Malé Karpaty and Považský Inovec Mts: Implications for the position of the Klape and related units in Western Slovakia. Geol. Carpathica 46, 101-112.
- Plašienka D. 1996: Cryptic ridges or collisional belts? *Miner. Slovaca* 28, 75–79 (in Slovak with English summary).
- Pober E. & Faupl P. 1988: The chemistry of detrital chromian spinels and its implications for the geodynamic evolution of the Eastern Alps. Geol. Rdsch. 77, 641–670.
- Racek M., Štípská P. & Powell R. 2008: Garnet-clinopyroxene intermediate granulites in the St. Leonhard massif of the Bohemian Massif: ultrahigh-temperature metamorphism at high pressure or not? J. Metamorph. Geology 26, 253-271.
- Rybár A. & Kantor J. 1978: Radiometric dating of selected formation of the Western Carpathians ⁴⁰Ar/⁴⁰K age of the eruptives from Upohlav Conglomerates of the Pieniny Klippen Belt. *Unpubl. Manuscript, Geofond archive*, Bratislava, 1–67 (in Slovak).
- Salata D. 2004: Detrital garnets from the Upper Cretaceous-Paleogene sandstones of the Polish part of the Magura Nappe and the Pieniny Klippen Belt: chemical constraints. *Ann. Soc. Geol. Pol.* 74, 351-364.
- Samuel O., Borza K. & Köhler E. 1972: Microfauna and lithostratigraphy of the Paleogene and adjacent Cretaceous of the Middle Váh Valley (West Carpathians). *GÚDŠ*, Bratislava, 1–246.
- Scharbert H.G. & Carswell D.A. 1983: Petrology of garnet-clinopyroxene rocks in a granulite-facies environment, Bohemian massif of Lower Austria. *Bull. Miner.* 106, 761–774.
- Schulze D.J. 1997: The significance of eclogite and Cr-poor megacryst garnets in diamond exploration. *Explor. Min. Geol.* 6, 349-366.
- Seifert A.V. & Vrána S. 2005: Bohemian garnet. Bull. Geosci. 80, 113-124.
- Smulikowski K. 1967: Eclogites of the Śnieźnik Mts. in the Sudetes. *Geol. Sudet.* 3, 7–180.

- Šilar J. 1956: Occurrence of the Carboniferous coal in Senonian conglomerates in Váh valley near Púchov. *Čas. Min. Geol.* 1, 334–343 (in Czech with German summary).
- Tomaś A., Olszewska B., Golonka J., Cieszkowski M. & Krobicki M. 2004: Devonian exotics in the Pieniny Klippen Belt flysch and their significance for the Paleozoic plate tectonic reconstruction of the West Carpathians. *Geolines* 17, 93–94.
- Túnyi I. & Márton E. 2002: Cenozoic paleomagnetic rotations in the Inner Western Carpathians. Geol. Carpathica, Spec. Issue 53, 128-129.
- Uher P. & Broska I. 1996: Post-orogenic Permian granitic rocks in the Western Carpathian-Pannonian area: geochemistry, mineralogy and evolution. *Geol. Carpathica* 47, 311–321.
- Uher P. & Marschalko R. 1993: Typology, zoning and chemistry of zircon from main types of granitic and rhyolitic pebbles in conglomerates of the Pieniny Klippen Belt Cretaceous Flysch (Western Slovak segment, Western Carpathians). Geol. Carpathica 45, 171-184.
- Uher P. & Pushkarev Yu. 1994: Granitic pebbles of the Cretaceous flysch of the Pieniny Klippen Belt, Western Carpathians: U/Pb zircon ages. Geol. Carpathica 45, 375-378.
- Uher P., Marschalko R., Martini E., Puškelová Ľ., Streško V., Toman B. & Walzel E. 1994: Geochemical characterization of granitic rocks pebbles from Cretaceous-Paleogene flysch of the Pieniny Klippen Belt. *Geol. Carpathica* 44, 113–122.
- Vozárová A. & Faryad S.W. 1997: Petrology of Branisko crystalline rock complex. In: Grecula P., Hovorka D. & Putiš M. (Eds.): Geological evolution of the Western Carpathians. *Miner. Slovaca — Monograph.*, Bratislava, 343–350.
- Vrána V., Štědrá V. & Fišera M. 2005: Petrology and geochemistry of the Běstvina granulite body metamorphosed at eclogite facies conditions, Bohemian Massif. J. Czech Geol. Soc. 50, 95-106.
- Wagreich M., Faupl P. & Schlagintweit F. 1995: Heavy minerals from Urgonian Limestone pebbles of the Northern Calcareous Alps (Austria, Bavaria): further evidence for an intra-Austroalpine suture zone. *Geol. Carpathica* 46, 197–204.
- Wierzbowski A., Aubrecht R., Krobicki M., Matyja B.A. & Schlögl J. 2004: New data on Jurassic stratigraphy and palaeogeography of the Czertezik Succession, Pieniny Klippen Belt (Western Carpathians) of Poland and Slovakia. *Ann. Soc. Geol. Pol.* 74, 3, 237–256.
- Wieser T. 1985: Some remarks on the sedimentation, composition and provenance of exotics-bearing conglomerates in the Western Polish Carpathians flysch formations. In: Wieser T. (Ed.): Fundamental researches in the western part of the Polish Carpathians. *Guide to excursion 1. XIII CBGA Congress*, Cracow, Poland, 57–68.
- Zoubek V. 1931: Caractéristique de quelques roches cristallophylliennes et éruptives des galêts exotiques des conglomérats sénoniens et paléogènes des Carpathes occidentales. *Knih. St. Geol. Úst. ČSR* 13, 353–358.